# WaterSMART

**A Three-Year Progress Report** 



### Mission Statement

The U.S. Department of the Interior protects America's natural resources and heritage, honors our cultures and tribal communities, and supplies the energy to power our future.

Cover Photo: Funded through the WaterSMART program, the Colorado River Basin Study joins seven states, Native American tribes, and non-governmental organizations with Reclamation and other Federal entities to create a common technical framework for future discussions about strategies to address water supply and demand imbalances. The Colorado River (shown here near Needles, California) provides water for over 30 million people, irrigates nearly 4 million acres of land in the U.S. and Mexico, and supplies hydropower plants that generate more than 10 billion kilowatt-hours annually.

## **WaterSMART**

**A Three-Year Progress Report** 

#### **Message from the Secretary**

Water is the lifeblood of communities and citizens across the Nation. Leading our country toward a sustainable water resources future is an important priority of the Obama Administration. In many areas of the country, dwindling water supplies, more frequent droughts, and rising demand for water are forcing communities, water users, and governments to expand their thinking about water usage and find new solutions to help ensure stable, secure water supplies for future generations. In 2010, I issued Order 3297 establishing the WaterSMART initiative, a Department-wide program that recognizes Interior's role in providing Federal leadership in the pursuit of a sustainable water supply for people, the economy, and the environment.

WaterSMART establishes a framework for leadership on the path to water sustainability. The WaterSMART program provides assistance to water users in adopting more efficient use of water, integrates the Department of the Interior's water and energy policies, and coordinates the water conservation activities among all of Interior's bureaus and offices.

The Department established a performance goal of enabling the conservation of 730,000 acre-feet of water by the end of 2013, and we are well on the way to reach this goal with more than 500,000 acre-feet conserved during the first three years. WaterSMART recognizes that, for Federal investments to be effective, we need strong partnerships with State, Tribal, and Local governments, as well as with water users, stakeholders, and the public. Our work with partners is directly responsible for many of the successes we highlight in this report.

This progress report provides an overview of the many accomplishments of the Interior agencies in the first three years of the WaterSMART initiative. The report shows we are making a difference on the ground and bridging divisive issues that are the source of long-standing water conflicts.

Through the Bureau of Reclamation, a series of Basin Studies developed through extensive collaboration have been completed and more are in progress, which are providing options and strategies for future actions that will narrow the gap between supply and demand. Reclamation is investing in projects that improve the water supply for irrigation users, provide in-stream flows for native fish, and provide new, clean hydropower to meet our energy needs. The U.S. Geological Survey has invested in a new nationwide Water Census, and its scientists are creating new tools and information for use by water managers and the public. Moreover, Interior agencies are walking the walk through conserving water at our more than 2,400 locations across the Nation.

This report demonstrates the successes we are already having as we pursue a sustainable water future. But there is much more to accomplish. Through WaterSMART and its emphasis on leadership and partnership, we will build on these successes. Together we can and must meet the water resources challenges of the future.

KEN SALAZAR Secretary of the Interior

### **Contents**

Overview	1
Water Reuse: Developing and Supplementing Limited Supplies	5
Water Conservation and Efficiency: Stretching Existing Supplies	11
The Priority Goal for Water Conservation: 730,000 Acre-Feet by the End of 2013	23
A Comprehensive Landscape-Level Planning Strategy	27
The Energy-Water Nexus	39
National Water Availability and Use Assessment	45
Securing a Sustainable Water Future	53

### WaterSMART: A Three-Year Progress Report

The health, security, and economic well-being of the American people depend on adequate supplies of clean water. We use water to drink and stay healthy, produce energy, grow food, advance the economy, and engage in recreation. On a more basic level, water is vital to maintaining the healthy ecosystems that support our lives. But the amount of water available to support people, the economy, and the environment is finite. As our need for water continues to grow, available supplies will be increasingly strained, risking the depletion of our shared natural resources and raising the potential for conflict.

Three years ago, Congress passed the SECURE Water Act of 2009, directing the United States Department of the Interior to develop a sustainable water management policy. In 2010, Secretary of the Interior Ken Salazar established WaterSMART, combining existing programs with new initiatives to create a broad framework for wisely managing the Nation's water supplies. Through these programs, Interior is actively working with Tribal, State, regional, and local water managers to address a range of urgent issues associated with water scarcity.

**Sustainable Water Management** 

Sustainable water management means striving for balance – balance between the water we have, the water we need, and the water we use; between water for the present and water for the future; and between the water we take from rivers, lakes, and aquifers, and the water we leave to preserve the healthy ecosystems on which we depend.

Several factors contribute to the urgent need for balancing water supplies, including population growth and movement, changes in the economy, advances in technology, the movement toward energy independence, and variation in climatic conditions with associated impacts on water. Finite resources coupled with growing demands results in shortage. Continued increases in the demand for all uses of water will place even greater stress on our water supplies, especially the more limited water supplies of the Nation's arid regions.

The evidence of water shortage includes depleted groundwater sources, lower reservoir levels, and reduced stream flows. In April 2005, for example, the water stored behind Glen Canyon Dam in the Lake Powell reservoir was one-third of the full capacity, the lowest level in decades, due to prolonged drought in the Colorado River basin. As a result, not only is the water supply strained, but hydropower generation drops as well. Projected changes in the climate threaten to magnify the imbalance between water supply and water demand. Solving the problems caused by water shortage requires coordinated actions among all levels of government and among public, private, and non-governmental organizations.

Through the WaterSMART Program, Interior is providing leadership on the path to a secure and sustainable water future because without action, our demand for more water will quickly outstrip the amount available to

SECURE: Science and Engineering to Comprehensively Understand and Responsibly Enhance

WaterSMART: Sustain and Manage America's Resources for Tomorrow



Water stored behind Glen Canyon Dam in the Lake Powell reservoir is at its lowest level in decades.

us. The WaterSMART Program provides the scientific and financial tools and the collaborative environment needed to help balance water supply and demand through the efficient use of current supplies and the development of new supplies. By working together, we can sustain our shared water resources for future generations.

#### **Improving Water Management through Science**

Good resource management relies on accurate and complete information. We cannot successfully manage our water resources without understanding water supply, its many sources and timing, current demands for all uses, and future trends, risks, and uncertainties. Through WaterSMART, Interior is making use of the best available science in the assessments it conducts and the policies it employs. WaterSMART science has and will continue to inform the real-time decisions of water managers who need reliable estimates of current conditions in the hydrologic cycle and projections of supply and demand in watersheds throughout the Nation. Many examples of best available science are being developed through the WaterSMART Program. Much of that science can be accessed through the WaterSMART Clearinghouse, an online collaborative site where best practices and cost-effective technologies for water conservation and sustainable water strategies are shared with the public. Science also underlies the prioritized allocation of grants to support water conservation and sustainability.

Interior delivers the results of its scientific work through a variety of online tools and publications. As described in the chapter, "National Water Availability and Use Assessment," the U.S. Geological Survey initiated the first National Water Census in over three decades. The Census will provide State and local water managers essential information on hydrology and its role in watershed ecology. The USGS also published techniques for estimating water use and evapotranspiration and for assessing ecological water needs. The Bureau of Reclamation produced an online streamflow projection tool for water managers based on published results of collaboratively developed downscaled climate and hydrology projections.

Interior has also established institutions to enhance collaboration on basic and applied science. The USGS National Climate Change and Wildlife Science Center serves the scientific needs of natural and cultural resource managers as they plan for a changing climate. The center manages Interior's Climate Science Centers, which enable the USGS, water managers, and other basin stakeholders to exchange information on the basic science of climate change impacts. Basic science includes physical and biological research, ecological forecasting, and multi-scale modeling. The basic science produced through the Climate Science Centers benefits the members of Landscape Conservation Cooperatives, another collaborative institution described below and later in this report.

By using the best available science, Interior accomplishes two important water resource assessment and management objectives. First, it provides information that is difficult for individual water managers to obtain, with the highest degree of certainty in what is often an uncertain world. Second, it continues to push the goal higher for better management of precious water resources. Federal, State, and local government managers and water resource associations all recognize that they need more and better water data and improved water science – an important aspect of which is the need





The Southwestern Willow Flycatcher (above) and the Bull Trout (below) depend on a good supply of clean water to survive and flourish.

for improved analytical approaches that will contribute to new, adaptive strategies for management.

#### **Improving Water Management through Collaboration** and Cooperation

Interior is the Nation's largest wholesaler of water, steward of onefifth of the Nation's land, and administrator of the United States' trust responsibilities to Native Americans. Our understanding of water resource management has expanded from simply supplying water for domestic and irrigation needs to providing water for ecosystem health, municipal and industrial demands, energy and economic development, and recreation. At the same time, multiple levels of government and non-governmental organizations are involved. State laws govern the use, allocations, and management of most water resources and local laws govern many land use decisions. Communities are increasingly attuned to the need for water to ensure healthy ecosystems and avoid environmental degradation, and conservation groups are spearheading this agenda. To ensure an equitable sharing of water resources consistent with existing rights, a philosophy of collaboration and cooperation underlie the WaterSMART programs.

Two collaborative institutions – the Climate Science Centers and the Landscape Conservation Cooperatives – were established to foster greater collaboration. The accomplishments of these collaborative institutions are described in the chapter "A Comprehensive Landscape-Level Planning Strategy." The USGS and Reclamation are also partner agencies in the National Integrated Drought Information System, along with the National Atmospheric and Oceanic Administration, the Natural Resources Conservation Service, and a variety of State and local governments. There is a logical synergy in this partnership that provides leadership and an integrated approach to developing and using information on drought history, current conditions, and future projections to more effectively prepare for and manage drought.

The USGS approach to water use science, a key aspect of WaterSMART work, is also a highly collaborative process. The USGS works with water resource agencies in all fifty states, along with the U.S. Departments of Energy and Agriculture, the U.S. Census Bureau, and the U.S. Environmental Protection Agency, to name a few, in the process of estimating water use for the Nation. Finally, the USGS has commissioned a Water Census Advisory Committee under the auspices of the Advisory Committee on Water Information to provide guidance to the USGS on its WaterSMART activities through its twenty-seven member organizations and agencies. The Advisory Committee on Water Information also recently formed the Water Resources Adaptation to Climate Change Workgroup in response to recommendations from the Interagency Climate Change Adaptation Task Force's National Action Plan: Priorities for Managing Freshwater Resources in a Changing Climate and a report to Congress by the National Science and Technology Council, *Strengthening* the Scientific Understanding of Climate Change Impacts on Freshwater Resources of the United States. The workgroup will promote, support, and provide information for effective management and protection of water resources in the United States as the climate changes and will advise Interior and other Federal agencies on water policy as it relates to climate change adaptation.



Reliable and predictable deliveries of irrigation water are essential to farmers and ranchers in the West.





Sustainable water management takes into account water for recreation and for generating electricity.

#### WaterSMART: An Integrated Approach

Over the last three years, the WaterSMART Program has enabled Interior and its partners to act in response to near-term and immediate water shortages, and also to plan for longer-term needs. This progress report describes the steps taken by Interior to implement a comprehensive program that supports balanced water management. The chapters that follow explain how the programs fit together to meet the water management goals Congress established through the SECURE Water Act and that Secretary Salazar outlined in his sustainable water management policy.

The first three chapters highlight Interior's immediate and near-term strategies to work with an array of partners to cost-effectively develop new water sources and make the most of existing supplies. Beginning with projects funded through the Title XVI Water Reclamation and Reuse Program, the report describes the ways wastewater is being recycled to provide supplemental water for a variety of important uses ranging from environmental restoration to municipal, irrigation, and industrial use. Next, examples of on-the-ground conservation and efficiency projects funded through WaterSMART Grants illustrate how communities stretch available water supplies to relieve pressure on existing sources. Interior's efforts to reduce its own water footprint are described as well. The combined results of Title XVI projects, WaterSMART Grants, and other conservation programs are then quantified to show the progress made toward Interior's goal of 730,000 acre-feet of water conserved annually by the end of 2013. Resources made available in 2010 and 2011 have facilitated an estimated 488,000 acre-feet in annual water savings through these critical water conservation and reuse projects.

The remaining chapters focus on longer-term planning and assessment efforts, collaborative institutions, and making the connection between energy and water. This section of the report starts with a description of the components of the WaterSMART Basin Study Program. The chapter spotlights just a few of the in-depth, watershed-focused investigations that exemplify how the program contributes to our understanding of water supply and demand and the potential effects of climate change on both. The next chapter examines the inextricable link between energy and water. As illustrated in several examples, Interior's project partners expect to achieve significant energy savings through water conservation and are also integrating renewable energy into existing water distribution facilities. The final chapter returns to the theme of longer-term planning. It focuses on the components of the new National Water Census, which will fulfill the congressional directive to conduct a National Water Availability and Use Assessment. This comprehensive review of the Nation's water resources will provide water managers and the public critical information on the quantity and quality of water, the many ways we use those resources, and the links between water and the health of the environment.

Through WaterSMART, Interior and its partners are building on the successes of many existing activities. New complementary programs and funding mechanisms are also incorporated into WaterSMART to develop the science, technology, funding, and collaboration tools needed for us to better understand how much water we have, how much we need, and how to close the gap between the two. By continuing to expand on our efforts to date, Interior and its partners will make progress on the path toward a sustainable water future.

### Water Reuse: Developing and **Supplementing Limited Supplies**

Throughout the country, wastewater effluent from households and commercial and industrial facilities is collected at wastewater treatment plants where it is treated prior to disposal. Most of those wastewater treatment plants accomplish "primary" treatment (removal of suspended solids and organic matter) and "secondary" treatment (further biological treatment and disinfection) before discharging treated wastewater into streams or rivers, or into the ocean.

Water management agencies can stretch existing drinking water supplies and help to ensure that growing water demands can be met through advanced treatment of wastewater. In particular, in communities where downstream users are not already relying on that treated wastewater as part of their water source, reuse of wastewater can become an additional supply, as well as a way to reduce discharges into particularly sensitive ecosystems. In its 2012 report, Water Reuse: Potential for Expanding the Nation's Water Supply, the National Research Council of the National Academies calculated that if all coastal discharges of municipal wastewater were to be reused, the additional water available would be equivalent to about 6 percent of the Nation's current water use.

The State of California has made water reuse a fundamental part of its strategy to meet current and future demands and estimates that 900,000 to 1.4 million acre-feet of "new water" could be added to the State's supply by reusing municipal wastewater that currently flows to the ocean or saline bays. That potential new supply is about the amount of water needed for household use in San Diego and the surrounding metropolitan area. Similarly, the State of Texas is planning that its 2060 water supply will include about one million acre-feet of recycled water, meeting about 10 percent of projected demands.

In 1992, to implement Title XVI of Public Law 102-575, Reclamation established a program to address reuse of municipal wastewater,

"Municipal wastewater reuse offers the potential to significantly increase the nation's total available water resources."

-National Research Council of the National Academies (2012)


"If we didn't do reuse or conservation, we would have to go out and find more water. And the cost continues to go up to develop new water sources."

—Michael Thane Director of Utilities City of Round Rock, Texas



Purple pipe prior to installation by the Napa Sanitation District in California. This pipeline, which is being constructed as part of Reclamation's Title XVI Program, will deliver recycled water for landscape irrigation, reducing reliance on local and imported surface and groundwater supplies and reducing the amount of effluent released to San Pablo Bay.

agricultural wastewater, and naturally impaired groundwater or surface waters. Through the Title XVI Water Reclamation and Reuse Program, Reclamation works with water management agencies in the western United States and Hawaii as they plan, design, and construct water reuse projects. Title XVI is an important part of WaterSMART. Projects completed through the program can improve efficiency, providing flexibility and diversifying the water supply. Reuse is often a drought-resistant supply, since sources such as treated municipal wastewater continue to be available during periods of water shortages. Title XVI projects provide growing communities with new sources of clean water while promoting water and energy efficiency and environmental stewardship. Reclaimed water can be used for a variety of purposes, such as environmental restoration, fish and wildlife, groundwater recharge, municipal, domestic, industrial, agricultural, power generation, or recreation.

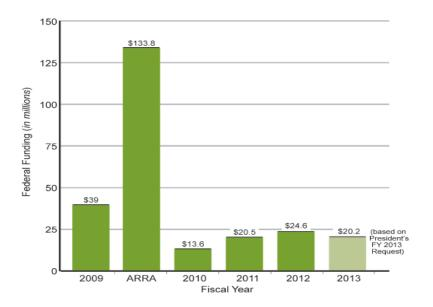




Under the law, Reclamation may provide up to 50 percent of the cost of planning activities conducted by project sponsors. Once Congress authorizes Reclamation to participate in the construction of a particular project, Reclamation may provide funding, as available, for up to 25 percent of the total project costs, with funding generally limited to no more than \$20 million per project. To date, 53 projects have been specifically authorized under Title XVI and two other projects have been undertaken through Reclamation's general authority to participate in research and demonstration projects.

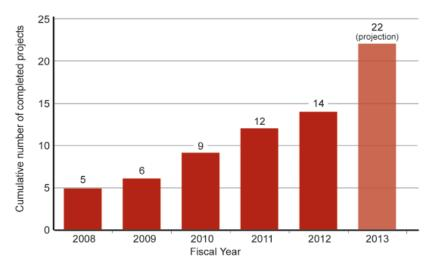
#### **On-the-Ground Progress**

In 2009, Reclamation awarded about \$133 million in funding under the American Recovery and Reinvestment Act (ARRA) to Title XVI projects using a competitive selection process. As the Title XVI Program was incorporated into WaterSMART in 2010, Reclamation built on the process used under ARRA. New criteria were developed to prioritize congressionally authorized projects for the limited Federal funding available. Criteria place an emphasis on cost-effective projects that demonstrate they will reduce demands on existing facilities, result in a drought-proof supply, improve water quality or enhance habitat, incorporate renewable energy and energy efficiency, and meet other important program goals.



In 2011, Reclamation incorporated those criteria into new funding opportunities and invited sponsors of congressionally authorized projects to submit applications for funding. In 2012, based on project sponsors' feedback, Reclamation made revisions to streamline the process and again invited applications for funding.

The results of recent funding can be seen in the number of congressionally authorized Title XVI projects that are finishing construction and beginning to deliver water. The Santa Clara Valley Water District in California expects to complete construction of its recycled water treatment facility in 2013. The new facility, built using \$8.25 million in ARRA funding and more than \$40 million in non-Federal funding, will treat secondary effluent to provide 9,000 acre-feet of recycled water per year to agricultural, industrial and landscape users to reduce dependence on existing potable water supplies and to reduce wastewater discharges.



As new projects become operational, the total amount of water delivered through Title XVI is increasing. Each year, project sponsors report the amount of water that their projects have delivered that year. Every acre-foot of recycled water delivered means that an equivalent amount of drinking water is available for other uses. Reclamation estimates that deliveries of recycled water each year will increase by almost 60,000 acre-feet from 2011 to 2013.

#### Title XVI funding since 2009.

About \$580 million in Federal funding has been provided for Title XVI through 2012, including \$231 million since 2009. Taking into account non-Federal cost share provided by project sponsors and other entities, at least \$2.3 billion in water reuse improvements have been constructed or will be finished by 2014.



Construction at the Santa Clara Valley Water District in California.

#### Completed Title XVI projects. Eight projects have finished construction since 2009, and eight others are expected to be completed in FY 2013.

Recycled water. Water deliveries through completed Title XVI projects are expected to increase over the next few years as additional project phases come on line. In 2011, Title XVI project sponsors reported that they delivered about 262,000 acre-feet of water that year. Congressionally authorized Title XVI projects together have a maximum estimated capacity of about 735,000 acre-feet per year at build out.

400 000 330,000 AF 300,000 (Projected) AF Acre-Feet of Water Recycled (Projected) 300,000 262,000 253,000 243,000 ΑF ΑF 199,000 AF 200,000 100,000 2010 2011 Fiscal Year

In New Mexico, for example, the **Albuquerque Bernalillo County Water Utility Authority** has now completed most of the water reuse construction activities that make up its Title XVI water reuse project. "Reuse and reclamation projects that allow for use of existing impaired water supplies are critical to managing water resources in the arid Southwest," says John Stomp, the Authority's Chief Operations Officer. "These supplies, like wastewater, used to be considered disposal problems, but they are vital resources if cleaned and used properly." Stomp points out that water reuse projects extend the life of other resources, reduce infrastructure cost for potable water supplies, and reduce the need for additional storage reservoirs.

The Authority's Title XVI project includes several elements, including reuse of industrial effluent from a local microchip manufacturer for irrigation use, blending of San Juan-Chama surface water from the Rio Grande with industrial effluent for irrigation and industrial use, and filtration of treated municipal wastewater and delivery of recycled water to irrigation and industrial sites in Albuquerque. The project also includes a demonstration effort to remove naturally occurring arsenic from two existing water supply wells so that they could be brought back into production. "I think Title XVI has been one of the most successful endeavors we have undertaken in Albuquerque," says Stomp. "It has been a tremendously valuable tool."

"These supplies reduce the impact from water rights transfers from agriculture to municipal and industrial supplies and can free up water that could be used to support instream flows for endangered species."

—John Stomp Chief Operating Officer Albuquerque Bernalillo County Water Utility Authority

The pump station at the Albuquerque Bernalillo County Water Utilities Authority's water reuse treatment facility, part of a Title XVI project. In Texas, the **City of Round Rock** is planning to meet 10 percent of its projected 2050 demands through reuse and conservation. The City is building new facilities to perform additional treatment of municipal wastewater so that recycled water can be delivered to parks and schools for irrigation. To keep the cost of new distribution pipelines to a minimum, the City has identified recycled water customers located near its existing wastewater treatment plant, the source of the water to be reused. Michael Thane, the City's Director of Utilities and Environmental Services, points out that the project will allow the City to stretch drinking water supplies further, postponing the need for new surface water rights acquisitions and more expensive capital improvement projects.

About \$950,000 was awarded for the City's Title XVI project this year, following \$2 million in Federal funding awarded over the past few years for the \$12.8 million project. "The Federal funding at twentyfive percent of the project cost is helping us in our entire water system capital improvement program," says Thane, "and is allowing us to build the system faster and sooner than anticipated." The project will begin to deliver recycled water in 2013 and is expected to provide 13,400 acre-feet annually once completed.

In southern California, the Orange County Water District completed construction of an indirect potable reuse project, the largest of its kind in the world, in 2008. The project now produces about 72,000 acre-feet of recycled water each year. The District brings treated wastewater to its Ground Water Replenishment System, where it performs a three-step advanced water treatment process – microfiltration, reverse osmosis, and ultraviolet light with hydrogen peroxide. The project is large – approximately \$480 million in total costs, including \$20 million in funding through Title XVI. "We took wastewater that would otherwise be discharged into the ocean and reclaimed it," says Mike Markus, the District's general manager. "Federal funding helps leverage dollars and helps push the project forward."

The District manages the large groundwater basin that lies under northern and central Orange County, a source that provides water for more than 2.3 million Orange County residents. Recycled water helps to replenish







Distribution pumps (top) and construction of a recycled water pipeline (bottom) at the City of Round Rock's water reuse facility, which has been funded through the Title XVI Program.

"In our case, early on, we were able to say that we had authorization for \$20 million in Federal funding and state bonds. Without that, we may not have been able to build the project."

—Mike Markus General Manager Orange County Water District

The reverse osmosis building at the Orange County Water District's Groundwater Replenishment System, which was completed under the Title XVI program.

the basin, which is otherwise recharged through imported water, the variable flows of the Santa Ana River, and local rainfall. "The only reliable supply to recharge groundwater is the Ground Water Replenishment System," says Markus. Water produced through the project is also used as part of a seawater barrier to prevent saltwater intrusion into the groundwater basin.

In addition to the Title XVI Program, Reclamation also makes funding available for smaller WaterSMART Grants for Advanced Water **Treatment**. Project sponsors such as States, Tribes, and irrigation districts apply for up to 50 percent of the cost of pilot or demonstration projects. Through WaterSMART Grants for Advanced Water Treatment, Reclamation helps to leverage funding that will accelerate the adoption and use of advanced water treatment technologies to increase water supply and to provide for long-term assessments of the potential for use of advanced water treatment. In 2010 and 2011 together, about \$3.3 million was provided for seven new pilot and demonstration projects. Among the projects selected for funding in FY 2011, Loving County, Texas, is working to examine the use of wind-powered vapor compression to desalinate brackish groundwater, potentially providing a local, sustainable water source for the County. Four projects are expected to be completed by the end of 2012. No new WaterSMART Grants for Advanced Water Treatment were awarded in 2012.



More than \$560 million in outstanding authorized Federal cost-share remains for authorized Title XVI projects. In 2011, Reclamation surveyed project sponsors about their plans and determined that sponsors of about 25 authorized projects will seek additional funding over the next two years. Together, those projects have an outstanding Federal cost-share of approximately \$375 million. In FY 2013, Reclamation plans to conduct an update of that survey.

As construction continues, Title XVI projects have the potential to make significant additional contributions to water supply sustainability. For example, the 36 Title XVI projects located in California together have the capacity to recycle more than 640,000 acre-feet of water per year – about 400,000 acre-feet per year beyond current production. Approximately \$323 million in outstanding Federal cost-share remains for those currently authorized projects.

Interest in funding to study potential new water reuse projects is strong. In 2011 and 2012, Reclamation made funding available for the development of feasibility studies to assess new projects. Each of those years, more than 25 applications for funding were received – or about three times the number of studies that could be funded. Seventeen potential water reuse projects are currently being studied as a result of \$2 million in Federal funding.

The President's budget for FY 2013 includes \$20.2 million for the Title XVI Program. Again this fall, Reclamation plans to make funding available, subject to final appropriations, for the continued construction of congressionally authorized Title XVI projects.



Construction of a 100 acre-foot capacity recycled water reservoir by the Sonoma Valley County Sanitation District, part of a Title XVI project to reduce reliance on groundwater supplies.

Below, Bureau of Reclamation Commissioner Michael L. Connor discusses water reuse with the District at the construction site.



### **Water Conservation and Efficiency: Stretching Existing Supplies**

Water conservation and efficiency are crucial to most western States' plans to ensure that water is available to meet demands into the future. The State of Texas plans to work toward increasing conservation and efficiency by about 1.5 million acre-feet per year by 2060, a volume that represents roughly 23 percent of the State's strategy to meet expected future demands. In California, the State has set a goal of a 20 percent reduction in urban water use by 2020 and is currently finalizing regulations to implement goals and best practices for agricultural water conservation. California has determined that higher levels of water delivery system performance can be achieved through infrastructure improvements such as regulating reservoirs, canal lining, additional system automation, and spill prevention. The State of Utah, similarly, has identified water conservation as a critical step in postponing development of new water supplies, and has set a goal of reducing per-capita consumption of water 25 percent by 2050 – or about 500,000 acre-feet of water per year in Utah alone.

Consistent with efforts being carried out at the State level, Reclamation's water conservation activities are a key aspect of efforts through WaterSMART to achieve sustainable water management. Through WaterSMART Grants – specifically Water and Energy Efficiency Grants, the main category for funding of on-the-ground projects – Reclamation provides 50/50 cost-shared funding, on a competitive basis, to non-Federal partners that wish to implement water conservation and efficiency projects. Irrigation and water districts, Tribes, States, and others with water or power delivery authority apply for funding of projects that can be completed in two to three years. Improvements include lining or piping of canals, installation of advanced measuring devices, irrigation system automation, installation of residential water meters, and activities that reduce urban water use, among other types of projects. Many WaterSMART Grant projects accomplish important program goals beyond water efficiency, including increasing the use of renewable energy, protecting endangered species, or facilitating water markets.

Funding for non-Federal partners' water conservation and efficiency improvements is a fundamental aspect of WaterSMART.

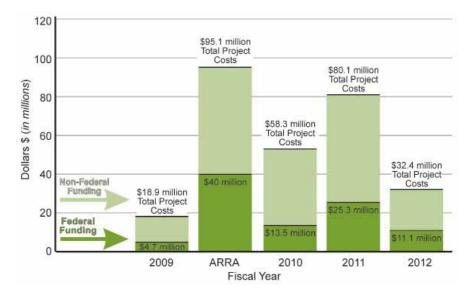


Construction by the Davis and Weber Counties Canal Company in Utah to line a canal with reinforced concrete. As a result of the improvements, about 7.100 acre-feet of water that was previously lost to seepage can be used to alleviate water shortages in the area. The \$7.3 million project, which was constructed using \$3.6 million in ARRA funding, is now complete.

#### **On-the-Ground Progress**

In 2009, more than \$44 million, including \$40 million in ARRA funding for projects that have now been completed, was provided to non-Federal project sponsors for water conservation and efficiency improvements. The following year, Reclamation's existing grant program was expanded as it was incorporated into WaterSMART. In 2010 and 2011 together, Reclamation awarded more than \$38 million in WaterSMART Grants to project sponsors to implement 95 new on-the-ground water management improvements. Once the sponsors of those projects contribute non-Federal funding to each of those efforts, more than \$138 million in improvements will result. To date, about 25 of those projects have been completed, with the others under construction or will begin construction soon. In addition, 32 new projects have been selected for funding in 2012. Reclamation has awarded a total of \$11.1 million for those new projects, with construction of additional improvements to begin this winter and spring.

Leveraging Funding. Through WaterSMART Grants, Federal funding (shown here in dark green), is leveraged with at least 50 percent non-Federal funding (light green) to accomplish on-the-ground water management improvements.



Sponsors match Federal funding dollar for dollar on all WaterSMART Grant projects, and many sponsors are able to secure non-Federal funding beyond that required 50 percent level. WaterSMART Grants therefore work to leverage funding: since 2009, about \$94 million in Federal funding has been used to implement more than \$280 million in water management improvements across the West.

In Texas, the **Lower Colorado River Authority** has made a significant effort over the last few years to improve the efficiency of the 1930s era water delivery system in its Gulf Coast Irrigation Division. The need for action has been highlighted by recent drought conditions: for the first time in 100 years, water has not been available to farmers served by the system. The Authority recently completed a long-term strategic plan that identified steps necessary improve the reliability of water for farmers. The plan included recommendations for a new Supervisory Control and Data Acquisition (SCADA) system and automation of major check structures within the irrigation canal system.

In 2010, the Authority began implementation of the plan through a \$257,000 WaterSMART Grant to complete a \$535,000 improvement project. The Authority has automated eleven new canal gate structures and installed a radio-based communication system to remotely operate those

"With Federal funding, we were able to add SCADA and automated spill site monitoring to the project, meaning that we will be able to get a lot closer to being able to verify the savings of the new gates."

—John McLeod Project Manager Lower Colorado River Authority gates. The project also included a new SCADA system that automatically controls water levels in the canal system and collects and displays realtime canal data for system operations. With the new system in place, the Authority is able to maintain precise control of water levels in the canals for accurate water delivery to each farmer's field.

The Authority's project manager, John McLeod, points out the costeffectiveness of the project relative to other options. "We identified this as one of the lowest cost improvements that could be made to save water," says McLeod. The project has now been completed, and is expected to result in 2,560 acre-feet of water savings annually. Conserved water will be marketed to existing municipal water customers through an agriculturalto-urban water transfer program established under 1999 Texas law. The Authority also estimates that the project will reduce energy consumption by approximately 132,000 kilowatt hours per year, primarily through reductions in pumping.



In Oregon, the **Three Sisters Irrigation District** was selected for an \$859,000 WaterSMART Grant in 2011. That funding is being used to complete work on a \$3.3 million phase of the District's ongoing collaborative effort with the Deschutes River Conservancy to improve its delivery system. Over the last century, irrigation demands have been much greater than the water available from Whychus Creek, and parts of the creek that serve as critical habitat for steelhead and Chinook salmon often dried up in August or September. The District estimates that as much as 50 percent of the water diverted for irrigation through open, unlined canals was seeping into the porous, volcanic soils before it reached farms, presenting a clear opportunity for improvements. "Our creek happens to be a major spawning territory for summer steelhead," says Marc Thalacker, the District's general manager, "and there has been an incredible amount of attention paid to Whychus Creek."

The WaterSMART Grant project includes work to convert almost four miles of those canals to buried pipe, which is expected to result in



An existing canal gate (above) at the Lower Colorado River Authority's Gulf Coast Irrigation Division in Texas. Operation of manual gates such as this one requires that an employee travel throughout the 300-mile canal system, limiting the Authority's capability to deliver precisely the amount of water needed by farmers.

Automated gates like the one shown (left) here during installation, along with a radio-based control system, will allow the Authority to operate a portion of its system in real time, avoiding spills and overdeliveries. This gate and others were installed as part of a WaterSMART Grant.



The unlined Uncle John diversion prior to work by the Three Sisters Irrigation District to install buried pipe. This open, unlined canal was used to transport water from Whychus Creek, in the Deschutes River Basin in Oregon, for irrigation.





Through piping projects such as this one, the Three Sisters Irrigation District and the Deschutes River Conservancy have been able to protect more than 20 cubic feet per second of Whychus Creek flows, effectively meeting the Oregon Department of Fish and Wildlife's instream flow target for steelhead and Chinook salmon.

"Through projects like these, we are creating sustainable agriculture, and also addressing Clean Water Act and Endangered Species Act concerns. We are also avoiding future conflict, and we are getting there because we are able to restore the stream."

—Marc Thalacker General Manager Three Sisters Irrigation District



750 acre-feet of water savings annually. That conserved water will be marketed for a protected instream right to restore Whychus Creek streamflows. Restoring fish passage and re-introducing salmon and steelhead to the region, in turn, was a key part of the agreement to relicense the Pelton-Round Butte Hydroelectric Project in the Deschutes Basin. In 2011, the Deschutes River Conservancy surpassed the Oregon Department of Fish and Wildlife's instream flow target for the upper reach of Whychus Creek–20 cubic feet per second–through the cooperative efforts of landowners and the District, including work completed as part of previous WaterSMART Grant projects. Water savings resulting from the District's current project will add to those instream flows.

As part of the project, the District will also install a 950-kilowatt capacity turbine generator, a renewable source of energy that will supply 3.1 million kilowatt-hours of electricity each year. Revenue from generation of electricity is also a potential source of funding for future water conservation improvements, according to Thalacker. "These projects would not be happening without this Federal funding. It would be an incredibly slow process. Instead, we're almost at the finish line." Construction of the project is expected to be finished in 2013.

#### **Collaborative Projects for the Bay-Delta**

In 2011, Reclamation and the Department of Agriculture's Natural Resources Conservation Service began a new partnership to leverage funding for water delivery agencies and agricultural producers to California. The joint effort is an important part of meeting the 2009 Interim Federal Action Plan for the San Francisco Bay/Sacramento-San Joaquin Delta. Through a competitive process, Reclamation made \$4.1 million in WaterSMART Grants available to five irrigation districts so that improvements that save water or improve water management could be made in the systems that deliver water to farmers. NRCS, in turn, committed to provide \$7 million to farmers who receive water from those districts so that on-farm conservation improvements could also be made throughout those five districts. Two of those projects have now been completed.





Installation of pipe at the South San Joaquin Irrigation District, part of a \$12.9 million project to convert the District's system from open channel delivery. With assistance from NRCS, farmers who receive water from the District are taking advantage of the new automated, pressurized system to convert from flood irrigation to more efficient sprinkler and micro-drip systems.

The South San Joaquin Irrigation District in California has combined \$1 million in WaterSMART funding with non-Federal funding to complete over \$12.9 million in improvements to its water delivery system. In the past, growers experienced difficulties converting from flood to pressurized irrigation because of moss and algae in the water delivered by the District via open channel. Some of those growers also relied on groundwater, which was becoming more salty and difficult to pump. Through the WaterSMART Grant project, the District built a state-of-the-art, pressurized irrigation system, replacing open channels and incorporating automated controls and updated metering technology. "It really was a collaborative process between the District and growers to come up with solutions," says Jeff Shields, the District's general manager. "We worked together from the beginning to design the system in a way that worked for everyone."

The improvements allow for precise measurement and accounting of water use, and also help the District to capture additional agricultural run-off for irrigation re-use. About 10 percent of the 50,000 acres of land within the District have now worked with NRCS to convert from flood irrigation to sprinkler or micro-drip irrigation systems that result in significantly less on-farm water use, with additional on-farm work continuing. "I am extremely happy with this new micro-irrigation system," says Samuel McGinnis, one of the landowners working with NRCS. "Now that I have converted from flood, I couldn't imagine going back."

"We had a viable project and a vision for how to do something innovative to solve a groundwater problem, to make the system more energy efficient for the district and for farmers, and to conserve water. But the project needed the economic support from Reclamation to bridge the shortfall in the budget set by the Board."

—Jeff Shields General Manager South San Joaquin Irrigation District

Canal lining by the Firebaugh Canal Water District in California. The project, which is now complete, is intended to prevent seepage losses and to control sediment, setting the stage for growers to work with NRCS to install high-efficiency drip irrigation systems.

"If we weren't able to complete projects like this one, we would have to find other ways to manage subsurface drain flows, such as the need to purchase additional land to expand our reuse area. Canal lining gives us multiple benefits; we can address subsurface draining issues and we are also able to generate conserved water that's transferable to South

—Jeff Bryant General Manager Firebaugh Canal Water District

of Delta contractors to

mitigate chronic water

shortages."



Through a \$1 million WaterSMART Grant that was also part of the joint Reclamation-NRCS effort in California, the Firebaugh Canal Water District has completed a \$2.8 million project to address seepage losses and sediment in the water it delivers to growers. By lining 2.6 miles of earthen canal with concrete, the District was able to decrease suspended silts so that growers can reduce the back-flushing and filtering needed for efficient on-farm irrigation systems. Growers are currently working with NRCS to implement drip and sub-surface drip irrigation systems. Jeff Bryant, the District's general manager, points out that the project is also an important part of the District's efforts to meet sediment load targets. The District is a participant in the Grassland Bypass Project, through which Reclamation and the San Luis & Delta-Mendota Water Authority work to prevent discharge of subsurface agricultural drainage water into wildlife refuges and wetlands in central California.

In May 2012, Reclamation selected a second round of projects to be funded jointly with NRCS as part of the Bay-Delta Restoration Program. Ed Burton, the NRCS State Conservationist for California until his retirement earlier this year, points out the value of the partnership for both agencies. "Reclamation has done excellent work helping to install new and efficient water delivery systems in rural communities but we had yet to find a way to marry up this work with what NRCS does helping farmers conserve on-farm water," says Burton. "These projects have helped us accomplish just that. Farmers have been able to install new and better irrigation systems that are linked to new Reclamation water-delivery infrastructure and together we have helped rural communities be better stewards of limited and precious water supplies."

Beginning this year, Reclamation and NRCS are also building on their experience in California to coordinate on water conservation projects westwide. In 2012, funding criteria for Reclamation's WaterSMART Water and Energy Efficiency Grants were expanded to identify proposals for water delivery improvements that could also be expected to lead to on-farm improvements. Four projects selected for funding will enable farmers to make additional on-farm improvements in the future. Reclamation

and NRCS are currently working to assess each of those new projects to identify opportunities for NRCS involvement.

#### The Water Conservation Field Services Program

Smaller-scale efficiency improvements (up to \$100,000 in Federal funding) and water conservation planning are funded through the Water Conservation Field Services Program, which was established in 1996 and was incorporated into WaterSMART in 2011. In 2010 and 2011, Reclamation provided 50/50 cost-shared funding for 129 projects through the program. Sixty-nine of those projects are now complete. In Utah, the City of St. George is using \$25,000 in Federal funding to carry out a \$50,000 program to provide rebates to customers who install pressure regulating valves on their irrigation systems. In Arizona, Bullhead City is using \$25,000 to revise its five-year water conservation plan, a key activity carried out under the program. Additional projects have been selected for 2012 funding, which were awarded in September 2012.

#### **System Optimization Reviews to Identify Future Improvements**

Through System Optimization Reviews, Reclamation also makes 50/50 cost-shared funding available for entities that deliver water to assess the potential for water management improvements and identify specific ways to implement those improvements in the future. In 2010 and 2011 together, Reclamation provided \$1.6 million to assist irrigation districts, municipalities, States, and Tribes in assessing the potential for future water management improvements. In the Lower Rio Grande Valley of Texas, the Harlingen Irrigation District operates 40 miles of open canal and 200 miles of pressurized lines to deliver water from the Rio Grande to the city of Harlingen and a large number of farmers in the area. The District has implemented a number of water efficiency measures in the past and wanted to determine which additional improvements would provide the best return on investment. Using \$73,000 in Federal funding, the District completed a System Optimization Review that evaluated the current conveyance efficiency of its canals and the potential benefits of Supervisory Control and Data Acquisition, automation, control structures, river and ancillary pumping, off-channel storage, and re-regulation of storage. According to Tom McLemore, the District's project manager, conducting a System Optimization Review was an important step in determining which types of improvements would be worth the cost. "The information we gathered will allow us to make improvements to the district and have data to support it," says McLemore. "It also allowed us to put a dollar value on improvements to determine whether they are good investments."

#### WaterSMART Clearinghouse

Interior has also established the web-based WaterSMART Clearinghouse, a tool for sharing water conservation information with the public and water resource managers. Through the Clearinghouse, information on best practices, case studies, education and outreach, sources of grants and other financial resources, research, and water data are available to the public. The 2010 Secretarial Order that established WaterSMART recognized that working toward sustainable water supplies involves coordination and collaboration – not only among Federal agencies but also State, Tribal, and local water resource managers – and called for creation of a public resource to coordinate and integrate strategies.

"The nice thing about the System Optimization Review is that it allowed us to step back, look at the district as a whole, and try to focus on where we could best spend funding on water efficiency improvements."

—Tom McLemore Project Manager Harlingen Irrigation District The WaterSMART
Clearinghouse, which can
be accessed online at:
www.doi.gov/watersmart,
is used to share best
practices for water
conservation and
sustainable water
strategies.



Web site users can search the Clearinghouse by topic or location, including State, river basin, or Tribal area to find information on subjects such as revolving loan programs, water treatment and engineering research, forecasting, and flow calculation tools. Water resource managers can submit information and website links to be added to the Clearinghouse. The initial phase of the Clearinghouse has been limited to gathering information from governmental agencies and land grant universities. Interior plans to look at expanding the types of entities that can submit information to the Clearinghouse in the future.

#### **Reducing Water Use at Interior's Facilities**

Interior is making considerable strides in conserving water use at its own facilities as well. The Secretarial Order that established WaterSMART requires that Interior meet and exceed the water consumption goals of Executive Order 13514, *Federal Leadership in Environmental, Energy, and Economic Performance*. Under the terms of the executive order, Interior must reduce its potable water use intensity 26 percent in terms of gallons per gross square foot by FY 2020 relative to a 2007 baseline. Interior must also reduce industrial, landscaping, and agricultural water use by 20 percent, measured in gallons, by FY 2020 relative to a 2010 baseline; promote and implement water reuse strategies; and achieve objectives established by the U.S. Environmental Protection Agency's Stormwater Management Guidance. Interior is making good progress towards these goals. Thanks to bureau efforts, Interior achieved an 11.2 percent reduction in potable water use intensity in FY 2011 exceeding the goal of 8 percent.


Interior's bureaus are pursuing a broad range of water savings strategies. Bureaus are implementing water efficiency best management practices recommended by the Department of Energy's Federal Energy Management Program and are using EPA's WaterSense products, including toilets, faucets, urinals, and showerheads. Bureaus are installing low-flow or ultra-low-flow plumbing fixtures in all new facilities. Landscaping design and construction is increasingly emphasizing native plant species, minimizing or eliminating artificial irrigation, and maximizing efficiency of necessary irrigation through the use of drip systems, precipitation detection systems, and optimal timing. Many Bureau facilities are putting in place water reuse strategies, such as treating gray water from restroom sinks, showers,

To meet Executive Order 13514, Interior is working to reduce its potable water use intensity 26 percent by 2020.

or laundry, and then using that water for landscape irrigation. Finally, to comply with EPA's Stormwater Management Guidance, new buildings are designed to maintain or restore the predevelopment hydrology of the site with regard to temperature, rate, volume, and duration of flow using site planning, design, construction, and maintenance strategies.

Interior is in a unique position to demonstrate the importance of water conservation and the innovative water saving strategies that can be put to use. Interior owns and operates approximately 47,000 buildings, and over 70,000 structures, at 2,400 locations across the United States, Puerto Rico, and U.S. territories. About 477 million visits are made to these facilities each year, which gives Interior a tremendous opportunity to showcase water conservation efforts and influence behavior. Many bureaus showcase energy efficiency, renewable energy, and water conservation projects through kiosks and interactive displays at visitor centers. Public information related to drought and water conservation is also available at many Interior facilities. The Secretary's Youth Initiative further promotes conservation efforts and instills involvement with today's youth who will play a key role in water management for future generations.

Newly constructed or renovated visitor centers provide excellent examples of some of the proactive water saving strategies employed by Interior. The U.S. Fish and Wildlife Service recently opened a new visitor center at the **Neosho National Fish Hatchery** in Missouri. In addition to including many energy saving features, the Neosho building uses low-flow plumbing fixtures that conserve 28,225 gallons of water annually. Also, using hatchery spring water for large aquariums eliminates the need to de-chlorinate potable city water, while water-efficient landscaping with native plants and forbs avoids chemical use and irrigation. Stormwater containment and drainage swales conserve even more water and the implementation of a stormwater management plan reduces impervious cover, promotes infiltration, and captures and treats the stormwater runoff from 90 percent of the average annual rainfall using acceptable best management practices. Finally, an abandoned fish pond was used as a stormwater collection/retention pond for runoff by re-grading and planting aquatic vegetation.



The Neosho National Fish Hatchery in Missouri, where innovative water conservation features have been incorporated into the design of a new visitor center.

In 2011, the National Park Service began the restoration of the original water cisterns at Castillo de San Cristobal and Castillo San Felipe del Morro at **San Juan National Historic Site, Puerto Rico**. Harvested rain water will be directed out of the cisterns to a treatment system that will allow water to be used for toilets, showers, and hose bibs. When completed, the cisterns will have a storage capacity of more than 1.2 million gallons and will save \$12,000 annually in water costs.



Cisterns at the San Juan National Historic Site in Puerto Rico. The original cisterns have been restored and are part of a system used to harvest and treat rainwater for use on site, saving water costs at the facility.

Another example of water conservation comes from Reclamation's **Snake River Area Office** in Boise, Idaho, which reduced landscape water usage by replacing numerous water head sprinklers with drip irrigation and increasing mulching to retain moisture. The existing wood bark was replaced with two inches of permabark to increase moisture retention. Composting was established on site with grass clippings and leaves, which will then be put back into flower beds and around trees and bushes for added water retention. An outside water meter has been installed to measure and record irrigation water use separately from potable building water. This device will document water use and encourage reductions in potable water used for landscaping.

The National Park Service has nearly completed the first of three phases to restore turf and improve drainage on the **National Mall in Washington**, **D.C.** The first phase includes gutters surrounding three Mall Lawn Panels and two large underground cisterns that will collect stormwater. Meanwhile, a below-grade pump station and a new irrigation system will distribute the collected water. When all three phases of the project are completed, the amount of potable water required for irrigating the Mall lawn panels will be reduced by approximately 7.56 million gallons per year (a savings of 67.5 percent). The collection of stormwater will also improve regional water quality by reducing the amount of flow from the



Construction of turf and drainage improvements on the National Mall in Washington, D.C.

Mall into the Washington area combined sewer system and keep raw sewage and pollutants out of Chesapeake Bay tributaries.

These innovative projects demonstrate Interior's ongoing commitment to conserving water at Department facilities.

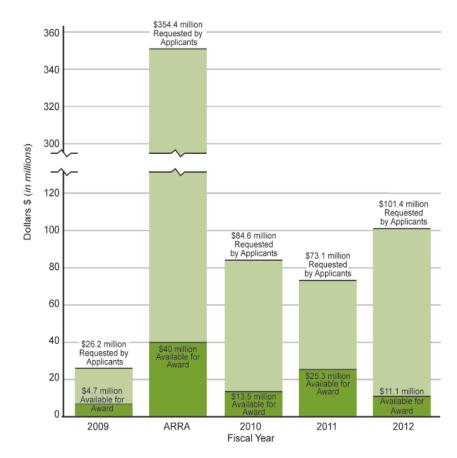
#### **Next Steps to Address Water Conservation and Efficiency**

WaterSMART Grant projects selected for award this year will begin construction this winter and spring. The President's budget for FY 2013 includes a request of \$21.5 million for WaterSMART Grants. Reclamation plans to announce a new funding opportunity this fall so that potential new projects can be selected as soon as funding is made available.

Interest in WaterSMART Grant funding continues to be much greater than available funding. Over the last three years, only a portion of highly ranked proposals could be selected for funding. In 2012, for example, 32 of the 167 proposals submitted by project sponsors could be selected for funding.

Even as interest in WaterSMART Grant funding remains high, Reclamation is working to ensure that opportunities are as inclusive as possible and that grant categories align with interest among applicants. For that reason additional outreach efforts are planned for 2013 to discuss the program with potential project sponsors.

This year, Reclamation is also working to record the key internal requirements and procedures used to select, award, and administer WaterSMART Grants. In 2012, Reclamation developed temporary Directives and Standards so that requirements are documented as soon as possible to ensure consistency and transparency. In 2013, as Reclamation takes steps to incorporate permanent Directives and Standards for the program into the Reclamation Manual, the public will be asked to review draft documents and to provide comments.



Continued Interest in WaterSMART Water and Energy Efficiency Grants. Over the last four years, requests have been far greater than the Federal funding available for award. In 2012, applicants together requested over \$100 million, or about nine times the available funding.

Interior is also moving forward with implementation of the Cooperative Watershed Management Program, which has been established to support the formation and development of locally led watershed groups and to facilitate the development of multi-stakeholder watershed management projects. The program is an Interior initiative that will involve participation by multiple agencies, including Reclamation, the USGS, and the Bureau of Land Management, and will involve strong partnerships with States. The purpose of the program is to improve water quality and ecological resilience, conserve water, and to reduce conflicts over water through collaborative conservation efforts in the management of local watersheds. The Cooperative Watershed Management Program contributes to the WaterSMART strategy by providing funding to watershed groups to encourage diverse stakeholders to form local solutions to address their water management needs.

The CWMP will be implemented in three phases. This year, funding was made available for establishment or expansion of a watershed group. Interest in this new program is strong. In July 2012, Reclamation received 30 applications for funding to establish or expand watershed groups, together representing a request for approximately \$1.7 million. Eight awards totaling \$333,500 in Federal funding were made at the end of September 2012. Opportunities for assistance in implementing watershed management projects are anticipated in 2013 or 2014, depending on available funding.

### The Priority Goal for Water Conservation: 730,000 Acre-Feet by the End of 2013

Beginning in 2010, Interior and other Federal agencies established a series of outcome-based, near-term performance goals to help focus on key initiatives. One of the five goals identified as Interior's highest priorities for 2010-2011 was a new Priority Goal for Water Conservation: To enable capability to increase the available water supply up to 350,000 acre-feet by the end of 2011 through Reclamation's conservation-related programs.

For 2012 and 2013, Interior extended some of its goals, including the Priority Goal for Water Conservation. Interior and Reclamation are currently working to address that expanded Priority Goal: To enable the capability to increase the available water supply through Reclamation's water conservation programs to 730,000 acre-feet by the end of September 2013

**Contributing Activities** 

Initially, Reclamation addressed the Priority Goal for Water Conservation through two significant WaterSMART activities: WaterSMART Grants and the Title XVI Water Reclamation and Reuse Program. Both of those programs result in projects that have quantifiable water savings. Once other programs were reviewed, Reclamation concluded that the Water Conservation Field Services Program and several other regionally-focused water conservation efforts also result in quantifiable water savings that can contribute toward the goal.

In California, CALFED Water Conservation Projects provide state-wide benefits through water conservation, including quantifiable water savings that contribute to the Priority Goal. CALFED is a combined State of California and Federal program focused on restoring the Sacramento-San Joaquin Delta's fragile ecosystem and improving water supply reliability for urban and agricultural water users. Water use efficiency from districts linked to the Bay-Delta water supply can result in significant benefits to water quality, water supply reliability, and in stream flows.

Through the Yakima River Basin Water Enhancement Project in Washington, irrigation districts implement structural and nonstructural measures to increase the reliability of the irrigation water supply and enhance streamflows and fish passage in the Yakima River basin. Facility modifications and other steps through the project to reduce diversions lead to quantifiable water savings, which contribute to the Priority Goal.

The multi-agency, multi-interest group Upper Colorado River Recovery Implementation Program includes the Orchard Mesa Irrigation District Canal Automation Project, which is intended to augment flows in a critical reach of the Colorado River in western Colorado. Through the project, a new canal automation system will allow for irrigation diversions that more closely match actual water demands, resulting in water savings that contribute toward the Priority Goal. This reach of the Colorado River, upstream from the confluence with the Gunnison River, is heavily impacted by multiple Federal and private irrigation diversions. By September 30, 2013, Interior will enable the capability to increase the available water supply for agricultural. municipal, industrial, and environmental uses in the western United States through Reclamation's water conservation programs to 730,000 acre-feet. cumulatively since 2009.





The Sunnyside Division Board of Control's re-regulation reservoir, under construction (top) and after being filled (bottom). The reservoir was constructed as part of a project that contributes to Interior's Priority Goal for Water Conservation.

Water conserved through the project will be redirected to an existing hydroelectric power plant that discharges back to the river upstream of the depleted river reach, augmenting flows in critical habitat and increasing clean renewable energy. This large, multi-year project includes state and local cost-shared funding.

#### **Calculating Water Savings**

Each year, Reclamation reports the water savings expected to result from water conservation activities funded that year. Water savings for each funded project are based on estimates of the number of acre-feet expected to be conserved each year once that project becomes operational. The estimates are provided by non-Federal project sponsors in applications for financial assistance, feasibility reports and other project planning reports, and National Environmental Policy Act documents, and are based on water measurement and accounting records, calculations by the project sponsor's engineering sources, hydrologic modeling, statistical analysis of historic climatic data, and other information.

For example, in January 2011, the Fort Shaw Irrigation District in Montana submitted an application for a new WaterSMART Grant. The District planned to convert a section of open, unlined canal to a new pipeline to address water losses due to seepage, and requested \$103,000 for the \$222,000 project.

As part of its application materials submitted to Reclamation, the District made an estimate that the project would lead to savings of 4,158 acre-feet of water each year once constructed. A team of Reclamation employees with technical expertise then assessed the District's water savings estimate, assumptions, and supporting calculations as part of the competitive review of all applications for funding. The project was selected for funding in the spring of 2011. Once Reclamation and the District executed a financial assistance agreement for the project in September 2011, water savings of 4,158 acre-feet expected to result from the improvement were reported toward the FY 2011 Priority Goal target. The project is currently under construction.



To address seepage losses in its open canal, the Fort Shaw Irrigation District in Montana is converting a section of that canal to buried pipe. The project is being completed through a 2011 WaterSMART Grant, and water savings resulting from the improvement contribute toward Interior's Priority Goal for Water Conservation.



#### **Progress Toward the Priority Goal**

Projects funded in FY 2010 and FY 2011 are expected to result in 487,839 acre-feet of water savings per year, above the original Priority Goal of 350,000 acre-feet per year by the end of FY 2011. Reclamation anticipates that at least 100,000 acre-feet in additional water savings every year will result from FY 2012 projects. Based on water savings reported through FY 2011 as well as those projections for FY 2012, Reclamation and Interior are on track to achieve the goal of 730,000 acre-feet of water savings.

### Steps to Increase the Accuracy of Water Savings Estimates

In 2011, Reclamation began an effort to confirm project sponsors' water savings estimates by conducting on-site tests for a small number of projects, on a pilot basis, prior to construction. One set of tests is being conducted for the Florida Farmers Ditch Company in Durango, Colorado, which has been awarded a WaterSMART Grant to line 1.8 miles of open canal with concrete. Before construction began, Reclamation conducted early and late season "inflow/outflow" tests at the site. Using acoustic Doppler Devices, Reclamation measured the flow in and out of the canal section on each occasion, as well as channel depth. By subtracting the amount of water flowing out of the canal from the amount that entered that section of canal, the seepage rate was calculated. Once the project has been completed in 2013, Reclamation will return to measure post-project seepage rates. Similar inflow/outflow tests will be completed before the East Hoytsville Ditch Company in Utah begins work to convert 15 miles of open canals to pipe to confirm the water savings resulting from that project.

Interior reported 254,000 acre-feet toward the goal in FY 2010 and a cumulative amount of 487,000 acre-feet at the end of FY 2011, exceeding the two-year goal of 350,000 acre-feet. Based on projections, that cumulative total will rise to over 587,000 acre-feet per year at the end of FY 2012, well above the target for that year.

Interior expects to achieve its total goal of 730,000 acre-feet per year — about the amount of water needed for household use in Denver, Colorado and the surrounding metropolitan area each year — by September 2013.

Another type of testing – "ponding" tests – will be conducted before the East Columbia Basin Irrigation Company in Washington converts about 85,000 feet of open ditch to pipeline to addressing current seepage losses. By placing a temporary dam in the ditch, the drop in water elevation and the amount of water necessary to maintain a constant water level can be measured, leading to a calculation of the current rate of seepage.

Once the first round of tests has been completed in the fall of 2012, Reclamation will assess the results of this pilot effort. If necessary, additional adjustments to selection criteria and review processes will be considered to further improve water savings estimates.

In 2012, Reclamation also took steps to increase consistency in the water savings estimates developed by WaterSMART Grants project sponsors. Reclamation now includes a series of specific questions for applicants that reflect the particular steps necessary to develop accurate water savings estimates according to the type of project proposed. For example, applicants proposing canal lining or piping projects to address seepage losses are asked to provide detailed descriptions of the ponding tests or inflow/outflow tests conducted by the applicant. Applicants proposing installation of municipal meters, on the other hand, are asked for detailed information on existing water use patterns, any studies conducted in the region on the effect of meter installation on water use, and any other assumptions made.

#### **Next Steps**

Once FY 2012 funding has been awarded under the programs that contribute toward the Priority Goal for Water Conservation, final water savings will be reported for that year. Reclamation will also build on the steps taken so far to conduct on-site, before-and-after tests to confirm water savings estimates for a second year. Reclamation is currently reviewing the WaterSMART Grant projects selected for FY 2012 funding and will work with project sponsors this fall to identify a small number of new projects to continue that pilot effort.

### A Comprehensive Landscape-Level **Planning Strategy**

Sustainable water management requires understanding and planning for changes in the future. Taking advantage of the program authority established by Congress through the SECURE Water Act, the Secretary of the Interior included a comprehensive landscape-level planning strategy as part of WaterSMART. The WaterSMART planning strategy consists of several programs designed to help Interior and its partners identify current and future water supply imbalances. Three primary activities described in this chapter form the WaterSMART Basin Study Program: West-Wide Climate Risk Assessments, Basin Studies, and Landscape Conservation Cooperatives. Climate Science Centers, which complement and inform the work of Landscape Conservation Cooperatives, are also described. Together, these activities allow Interior and its partners to integrate evaluations of water supply needs, the availability of water supplies, the anticipated risks to water availability, and the impacts of reduced availability and increased demands.

#### West-Wide Climate Risk Assessments

The Bureau of Reclamation conducts reconnaissance-level West-Wide Climate Risk Assessment studies to understand how changes in the climate might affect water supplies across the western United States. The West-Wide Climate Risk Assessment studies also provide information on how changes in the climate might affect the demand for water because the combined impact of these changes will lessen the reliability and predictability of water supplies. Reclamation needs the information developed through West-Wide Climate Risk Assessment studies to understand how variations in climatic conditions may change the management of river system operations. But non-Federal water managers benefit from having this information, too. For this reason, the studies provide baseline climate projections for use in WaterSMART Basin Studies and other water resources implementation studies.

The West-Wide Climate Risk Assessments have also produced valuable tools that provide immediate and direct benefits to water managers. Reclamation collaborated with Federal and non-Federal entities to develop two online computer applications water managers can use to plan for altered water supply conditions. The Streamflow Projections for the Western United States Web site allows users to access projected streamflow data from nearly 200 locations along streams and rivers in the western United States. The streamflow projections provided through this application are based on the *Bias Corrected and Downscaled* WCRP (World Climate Research Program) CMIP3 (Coupled Model Intercomparison Project Phase 3) Climate and Hydrology Projections archive data, developed collaboratively by Reclamation; Lawrence Livermore National Laboratory; Climate Central, National Oceanic and Atmospheric Administration, National Weather Service, Colorado Basin River Forecast Center; Santa Clara University; and Scripps Institution of Oceanography.



The Bias Corrected and Downscaled WCRP CMIP3 Climate and Hydrology **Projections** computer application provides a gridded archive of 112 contemporary projections of climate and hydrology on a monthly basis. The information covers the western United States for the period 1950 to 2009. The application can be accessed online at: https://gdo-dcp.ucllnl.org/ downscaled cmip3 projections.



Reclamation's Streamflow
Projections for the Western United
States allows users to access daily
and monthly streamflow projection
data at 195 locations along streams
and rivers in the western United
States. The information is based on
112 contemporary climate projections
and covers the period 1950 to 2099.
The application can be accessed
online at:

http://gis.usbr.gov/Streamflow\_Projections.

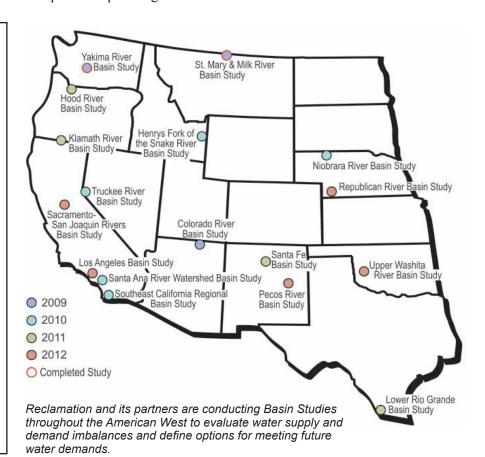
#### **Basin Studies**

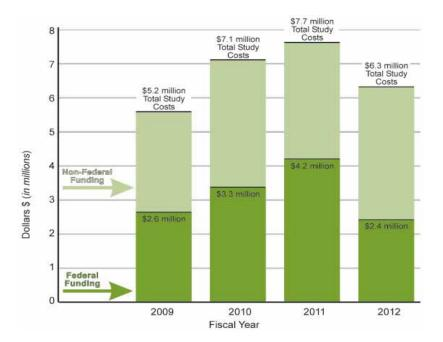
Reclamation began funding and collaborating with non-Federal entities on Basin Studies in 2009. The elements of each basin study enable the study partners to understand the water supply and demand imbalances in a watershed and also find ways to bring supply and demand into balance. The first element concerns supply and demand – how much water is currently used and expected to be used in the future compared to how much is available to supply those uses. Second, the studies help Reclamation and its partners comprehend the risk of continued imbalances to water and power operations. Third, Reclamation's partners will use this information to improve and optimize operations of existing water supply infrastructure, investigate the need for new infrastructure, recommend institutional reforms, and find ways to reduce demands through conservation and efficiency. Although the Basin Study Program does not fund project construction, the program provides an opportunity for the Basin Study partners to develop coordinated strategies for meeting common water management challenges.

Each of these elements is examined in the context of a changing climate to prepare for the potential effects of warmer temperatures and other variations in climatic conditions on water supply and demand. To accomplish this task, the Basin Studies build on baseline risk and impact assessments developed through the West-Wide Climate Risk Assessments. Reconnaissance-level information from the West-Wide Climate Risk Assessments provides a consistent basis for more in-depth analyses of river basins in the West. As a result, Basin Studies contribute to a more informed evaluation of possible adaptation options for meeting future water demands and careful consideration of the consequences of various actions on operations planning and other activities.

### Key Elements of a WaterSMART Basin Study

- State-of-the-art projections of future supply and demand by river basin.
- An analysis of how the basin's existing water and power operations and infrastructure will perform in the face of changing water realities.
- Development of options to improve operations and infrastructure to supply adequate water in the future.
- Recommendations on how to optimize operations and infrastructure in a basin to supply adequate water in the future.





Basin Study Funding Since 2009. The Bureau of Reclamation has leveraged \$12.5 million in Federal funding to conduct over \$26 million in collaborative water resources planning through the Basin Study Program.

Reclamation contibuted \$12.5 million in funding for 17 basin studies in the first four years of the program. Although the minimum required cost-share from non-Federal partners is 50 percent, the actual non-Federal cost-share exceeds that amount, with non-Federal partners contributing as much as 70 percent of the total cost of a study. Because Reclamation's partners participate at this higher cost-share level, Reclamation has been able to leverage \$12.5 million in Federal funding against \$13.8 million in non-Federal funding to advance these vital watershed studies. Four of the seventeen studies funded through WaterSMART are described in greater detail below and on the pages that follow to highlight the importance of collaboration to understanding water management issues.

### **Colorado River Basin Study**

The Colorado River basin is vast. Within the United States, the region includes the seven Basin States of Arizona, California, Colorado, Nevada, New Mexico, Utah, and Wyoming. Water from the Colorado River serves a number of beneficial human uses: increasing the reliability of water supplies for municipalities, industries, and farms and ranches; providing water for hydroelectric power generation; reducing the risks of flooding; and providing for recreation. Water from the river also provides an array of environmental benefits, supporting a wide diversity of fish and wildlife and their habitats, maintaining good water quality, and preserving flow and water-dependent ecological systems.

A recent period of prolonged drought in the region prompted the seven Basin States to work with Reclamation to develop strategies for lessening the impacts of water shortage. In 2007, the Secretary of the Interior issued interim guidelines for coordinating the reservoir operations of Lake Powell and Lake Mead – the two largest reservoirs on the river – through 2026 and to more effectively manage water supplies during periods of shortage within the lower Basin States. Interior worked closely with the States, Native American Tribes and communities, non-governmental organizations, and many other stakeholder groups to develop the guidelines.

The collaborative process strengthened relationships among the stakeholders, producing a regional partnership capable of responding to persistent drought.



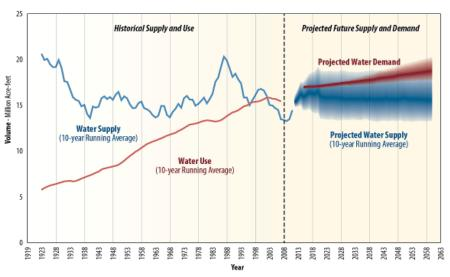
Visible rings along the shoreline of Lake Powell due to prolonged drought.

"Through the Colorado River Basin Study, the Basin States have taken established partnerships to a higher level, providing huge benefits to the States."

—Kay Brothers, Deputy General Manager of Engineering and Operations (retired) Southern Nevada Water Authority With the interim guidelines in place, Reclamation and its partners engaged in additional long range planning to further study the problems caused by water supply and demand imbalances in the basin. One of those studies, the Colorado River Basin Study, began in January 2010 as part of the WaterSMART Basin Study Program. The purpose of the study is to define the extent of water supply and demand imbalances in the basin through the year 2060. The study will also develop and analyze strategies to resolve those imbalances under a range of conditions that could occur during the next 50 years. The study is being conducted by Reclamation and seven States in collaboration with a broad range of stakeholders including Native American tribes and communities, agricultural users, purveyors of municipal and industrial water, power users and providers, recreational groups, conservation groups, and the general public.

Of particular importance, the Colorado River Basin Study provided the study participants an opportunity to collaborate on scenario planning. Given the historical variability of Colorado River inflows and the potential for increased variability in the future, there is great uncertainty associated with future water supply throughout the basin over the next 50 years. Developed with input from a broad range of Basin Study participants, the water supply and demand scenarios incorporate key factors that will drive future uncertainty. These factors include changes in natural systems including climate change, changes in demographics and land use, changes in technology and economics, and changes in social and governance structures.

Needs for water in the basin and the availability of that water differs as dramatically as the region's landscape. Consequently, the magnitude and timing of projected water supply and demand imbalances vary significantly across the basin. Preliminary results show the imbalance may be as



Historical supply and use and projected future Colorado River Basin water supply and demand.

#### Notes:

Water Supply represents natural flow as measured at the Colorado River above Imperial Dam, Arizona

Water Use and Demand include deliveries to Mexico in accordance with the 1944 Treaty with Mexico and losses such as those due to reservoir evaporation, native vegetation, and operational inefficiencies.

Projected Water Supply is computed as the average 10th, 50th (median), and 90th percentiles of the Study's 4 water supply scenarios. The average of the medians is indicated by the darker shading.

Projected Water Demand is represented by the Study's 6 water demand scenarios. The median of the scenarios is indicated by the darker shading.

high as 3.5 million acre-feet over the next 50 years, particularly when considering potential changes in climate. This large variance in projected imbalances will require the study partners to consider a wide variety of options to pursue a secure water future for the region.

Although the study will not result in the selection or funding of a particular proposed option, it is a critical first step toward establishing the common technical foundation for coordinated strategies to reduce future water supply and demand imbalances. Kay Brothers of the **Southern** Nevada Water Authority and Ted Kowalski of the Colorado Water **Conservation Board** stress the importance of the partnership to achieving workable solutions. Through collaboration on Colorado River Basin Study, the study partners are working cooperatively, strengthening the work and capabilities of all the partners.

Input on how to help resolve future water supply and demand imbalances has been sought from stakeholders with an interest in the basin. The study partners received over 150 ideas that were organized under the categories of increased supply, reduced demand, modification of operations, and governance and implementation.

The first study report was released in June 2011 and additional technical updates have been released since that time to reflect study progress and the ongoing input of stakeholders. A final report due out in the fall of 2012 will summarize the study, including findings related to the performance of various representative options and strategies. The study will create a framework for future collaborative discussions and planning efforts related to water management in the basin where potential changes in climate, record drought, population increases, and environmental needs have heightened competition for scarce water supplies.

Through the Colorado River Basin Study, Reclamation, the seven Basin States, and other interested stakeholders have worked collaboratively to examine supply and demand imbalances on the system from a basin-wide perspective. The preliminary results clearly show that such imbalances exist now and will persist into the future. Managing shared resources presents challenges that must be answered cooperatively. The Basin Study Program provides a forum for seeking cooperative solutions and the broad stakeholder involvement featured in the Colorado River Basin Study is a unique example of the benefits of the program.

#### Yakima River Basin Study

The Yakima River Basin Study, the first one completed under the WaterSMART program, continued an existing partnership between Reclamation and the Washington State Department of Ecology. Reclamation and the State are now using the information from the basin study to develop a resources management plan that integrates water needs.

Through an innovative and progressive take on partnership and collaboration, the Yakima River Basin Water Enhancement Project (YRBWEP) group sought to create a plan of action to solve decades of chronic water shortages worsened by drought. The water of the Yakima "The ability to share the collective wisdom and experience of water managers representing the seven Basin States, Tribes, the Federal government, and NGOs benefits all of the states involved."

—Ted Kowalski, Interstate and Federal Section Chief Colorado Water Conservation Board



Bumping Lake in Washington State.

The Yakima River Basin Water Enhancement Project: Partnership and Progress

The YRBWEP Action Plan

- Enhanced water conservation
- New or expanded water storage
- · Groundwater storage
- · Water marketing
- Modifications to existing operations and facilities
- Fish passage
- Fish habitat restoration

River basin is vital to a wide and diverse array of water users and needs. The YRBWEP group represents that diversity of needs by including irrigators, growers, municipalities, State and Federal agencies, Native American Tribes, and non-government organizations. This group met every two weeks for several months beginning in 2009 to develop a mutually acceptable plan for managing water in the Yakima River basin. The plan includes several critical elements the State of Washington will use to increase the reliability of water deliveries while improving the river ecosystem, including enhanced water conservation, new or expanded water storage, groundwater storage, water marketing, modifications to existing operations and facilities, fish passage, and fish habitat restoration.

Reclamation and its study partners contributed to the collaborative effort by combining previously-developed studies of water operations in the basin with climate projection data to create a Basin Study model. The model provided the information necessary for the group to consider the impacts of changing climate on those seven critical elements and to understand in greater depth the range of future water supply and demand imbalances.

The American Water Resources Association recognized the efforts of this broad partnership of Federal, State, Tribal, and non-governmental stakeholders with the association's first Integrated Water Resources Management award in 2012.

## Milk and St. Mary Rivers Basin Study

Also recently completed, the Milk and St. Mary Rivers Basin Study is another example of the benefits of scenario planning. All previous models for the Milk and St. Mary Rivers system relied on an assumption that future hydrology would look much like the hydrology of the past – a condition termed "stationarity." The models developed through the Basin Study Program included this traditional historic conditions model as well as five additional scenarios to assess the effects of various warming trends. The models developed for this basin study operate at a finer time-step resolution than previous models did. The results from all scenarios modeled showed



Aerial view of the Fresno Reservoir on the Milk River in North Central Montana.

increased shortages. Surprisingly, the shortage was not due to a decrease in water supply. Instead, the trend of future warming resulted in longer growing seasons and greater crop demands on water. While the Milk River Project is expected to continue delivering a volume of water consistent with current amounts, the increased demands will worsen shortages in the basin.

While the Milk River Project was authorized for irrigation purposes, it also provides a number of ancillary benefits, such as water that enhances fish and wildlife habitat. As demand on authorized purposes increases and as efficiencies in irrigation delivery and application increase, the secondary benefits will be harder to maintain.

The Federal government operates the major irrigation delivery infrastructure in the region, so Reclamation's involvement is essential to State water management. Federal involvement is also needed because of issues related to Native American trust responsibilities and international waters. Reclamation has a primary role in working with the Tribes and the State to implement water rights compacts in ways that achieve the goals of the compacts for the Tribes, while also protecting other water uses.

Reclamation provided the expertise needed to develop climate change scenarios. The State's in-house hydrologist collaborated with Reclamation's climate scientists and modelers to run the future climate scenarios with the river system model. The model will improve negotiation and implementation of Tribal compacts. The model will improve the State's ability to evaluate international water sharing arrangements with Alberta, Canada. The State will use the model as part of a decision support system to make informed decisions on how to direct resources to the best options.

The Basin Study confirmed the State's imperative to make faster progress on infrastructure improvements. Reclamation and the State will continue to use the model to assess water management related to endangered species and habitat issues, such as for the threatened bull trout.

"Basin modeling enabled us to understand how water supplies in the future, although they might be similar to what we have today, will not be sufficient to meet future needs in the region for irrigation and other uses. Warming trends will mean higher shortages in the future due to a longer growing season and higher crop irrigation demands for the water that we have available to us."

—Larry Dolan, Hydrologist Montana Department of Natural Resources



Water flowing to Lake Bowdoin National Wildlife Refuge in North Central Montana.

"The basin study provides a forum for a shared experience that engenders trust."

—Celeste Cantú, General Manager Santa Ana Watershed Project Authority





Celeste Cantú, General Manager of the Santa Ana Watershed Project Authority, and Jack Simes, Area Planning Officer for Reclamation's Southern California Area Office, at the Santa Ana Watershed Basin Study Climate Change Workshop.

#### Santa Ana River Watershed Basin Study

The Santa Ana River Watershed Basin Study illustrates how effective collaboration can improve water management. This basin study takes a crest-to-coast and corner-to-corner approach throughout a 2,400 square mile watershed, which encompasses everything from beach to mountain communities, to address the area's unique water resource challenges. The Santa Ana River watershed is home to more than 6 million people, and tens of millions more people visit the area each year. The region also has a large manufacturing, industrial, and agricultural base. Over 350 water, wastewater, and groundwater management, flood control, environmental and other non-governmental organizations, are working together as part of the Santa Ana River Watershed Project Authority on an Integrated Regional Water Resources Management Plan process called the "One Water One Watershed" Plan, or OWOW. Through the Basin Study Program, Reclamation is able to work in partnership with the Authority and its stakeholders to update key components of the plan.

The OWOW Plan takes a region-wide look at water supply and demand, population growth, water quality, flood control, and projected effects from climate change. Local water sources like the Santa Ana River are critical to the region, but water imports from the Colorado River and State Water Project also play a key role. However, by the time imported water reaches arid southern California, water from the Colorado River contains high concentrations of salt and many of the region's agricultural and manufacturing industries generate salt that requires disposal. This salt imbalance is just one example of the many challenges facing local water managers who work collaboratively through the Authority to effectively and efficiently manage water in the region.

Celeste Cantú, General Manager of the Authority, recently noted: "Western States and water management agencies need Reclamation's skills because Reclamation is a Federal agency whose staff understand best the water, culture, and needs here in the West." Reclamation and the Authority share a vision for effectively managing the Santa Ana River basin's finite water resources to meet future needs and are working in partnership to assess past, present, and future water needs. The Santa Ana River Watershed Basin Study is helping the Authority identify data gaps, conduct tradeoff analyses, address the effects of climate change, and develop effective adaptation strategies.

## Landscape Conservation Cooperatives and Climate Science Centers

Interior established the Landscape Conservation Cooperatives and Climate Science Centers as collaborative institutions to promote effective resource management based on representation of multiple scientific disciplines, an emphasis on consensus and shared decision-making authority, and reciprocal cooperation that increases trust, reduces conflict, and achieves common goals.

Climate Science Centers provide scientific information, tools, and techniques that land, water, wildlife, and cultural resource managers and other interested parties can apply to anticipate, monitor, and adapt to climate and ecologically-driven responses at regional and local scales. Climate Science Centers prioritize the delivery of fundamental science, data, and decision-support activities to meet the needs of the on-theground managers. This includes working with members of the Landscape

Conservation Cooperatives and others to provide climate change impact information on natural and cultural resources and to develop adaptive management and other decision-support tools for managers.

Landscape Conservation Cooperatives are independent partnerships that involve Federal, State, Tribal, non-governmental conservation organizations, and other partners. They have smaller geographic areas than the Climate Science Centers. Thus, they play an important role in identifying the priorities for science needed most by local resource managers. Because the areas for Landscape Conservation Cooperatives are smaller than those for Climate Science Centers, each Climate Science Center solicits science needs from multiple Landscape Conservation Cooperatives and other regional management stakeholders. These will be reconciled to create a set of regional priorities by the Climate Science Center's stakeholder committee, which will include representatives from relevant Landscape Conservation Cooperatives and other management entities. This strategic set of science needs will be captured in a science plan at each Climate Science Center, which will form the basis for annual project selection.

Landscape Conservation Cooperatives and Climate Science Centers will also work closely together on the conduct and delivery of science. It is now clear that effectively providing scientific information for management involves ongoing and direct engagement between scientists and resource managers.

#### **SECURE Water Act Report to Congress**

In 2011, the Secretary of the Interior issued the first SECURE Water Act Report to Congress. Using information generated from Reclamation's West-Wide Climate Risk Assessments, the report depicts the potential effects of climate change in the western United States. The report provides quantitative assessments of climate change impacts on temperature, precipitation, and streamflow. It also qualitatively describes the range of effects that climate change is projected to have on water supply from surface water, groundwater, and snowmelt, on reservoir operations, on flood management, and on the fish and wildlife in eight major basins of the western United States.

According to the report, projections of climate change and resulting impacts to water supply and demand vary across different parts of the western United States. Warmer temperatures may result in less snowpack accumulation in mountain areas, which will in turn change the amount and timing of snowmelt and other precipitation runoff. Changing climate conditions may also result in shifts in the amount and duration of rain received during the summer months. As a result, changes in climatic conditions are projected to have a wide range of effects on supply and demand due to shifting rain and snow patterns, winds, and temperatures.

The risks of flooding in the summer months appear to be greater under climate change. And in the absence of increased precipitation, agricultural water demands may increase significantly because plants will use more water during longer growing seasons. Subsequent editions of the report will continue to provide the information Congress and the American public need to better understand these kinds of changes as well as the range of other effects that climate change is projected to have on water supply operations, on the generation of electricity at hydropower facilities, and on fish and wildlife and their habitats.

Access Reclamation's SECURE Water Act Report to Congress at: www.usbr.gov/climate/SECURE

## **Next Steps**

#### **New Frameworks for the Basin Study Program**

SECURE feasibility studies, the final phase of the Basin Study Program, will provide Reclamation and its partners the opportunity to find ways to take action to bring water supply and demand into balance. After four years, significant progress has been made in the Basin Study Program. Reclamation published a framework with program guidelines in 2009. Incorporating lessons learned from four years of experience with studies such as the ones described in this report, Reclamation will finalize its internal directives in 2013. Moreover, with three studies completed and several more in the final stages of completion, Reclamation developed a framework to help the non-Federal partners take the next step.

Feasibility studies are more detailed investigations of the technical, economic, and environmental viability of a wide range of possible actions. Basin studies help Reclamation and its partners project the demand for water in the future, the availability of water to meet that demand, and the effects that climate change has on both. Options will include mitigation actions — those actions that reduce stress on water supply systems — developed through the basin studies. Because some change is inevitable, options will also include adaptation actions to sustain the resiliency of ecosystems and the dependability of water supply systems.

SECURE feasibility studies will not include recommendations regarding construction authority or appropriations. Instead, recognizing that governments at all levels face budget constraints and competing priorities for limited funding, Reclamation's role in undertaking these studies is to work with its partners to collaboratively develop regional or basin-scale solutions. As States, Tribes, and local entities continue to take greater leadership roles in water resources investments, Reclamation expects that project sponsors will see value in partnering with the bureau to complete feasibility studies.

Reclamation expects to publish a framework establishing the requirements of a pilot SECURE feasibility study in 2012 and announce the award of a pilot study in 2013. The pilot study will help Reclamation evaluate ways to incorporate climate change into the planning process. Planning for climate change through SECURE feasibility studies contributes to targets under Interior's Priority Goal for Climate Change, which provieds an assessment of the Nation's vulnerability to climate change and identifies coordinated adaptation response actions.

# **Activities of the Desert and Southern Rockies**Landscape Conservation Cooperatives

The Desert Landscape Conservation Cooperative recently published a report outlining the group's accomplishments to date, as well as ongoing and planned work. Through significant outreach efforts combined with a review of scientific and technical documents, the Science Working Group identified 533 research topics to improve our knowledge of the interdependence of ecosystems and hydrology. This research will tell us how ecosystems and hydrology interact to support life in the desert and how climate change will impact that life support. The Steering Committee established a set of criteria to focus research efforts on the most critical gaps in scientific and technical understanding of the desert ecosystems in



Geographic boundaries of the Desert Landscape Conservation Cooperative.



Geographic boundaries of the Southern Rockies Landscape Conservation Cooperative.

the Western U.S. Because Landscape Conservation Cooperatives support the application of basic science to resource management, the criteria emphasize and prioritize the science projects that will be most useful to managers in the field. Through this effort, the group has been able to disseminate information about progress on high priority research questions and spotlight needs for additional new research in areas of applied science.

The Southern Rockies Landscape Conservation Cooperative Steering Committee also developed priority resource areas for research. The group identified several broad categories of needed applied science research into the forests, river systems, and plant and animal species either endangered or critical to the healthy and sustainable functioning of ecosystems in this unique and diverse region of the country. Using prioritization criteria tailored to the environmental resource issues of the Southern Rocky Mountain region, the Science Working Group developed a list of six high priority science needs and five coordination needs.

Desert Landscape Conservation Cooperative Steering Committee		
Arizona Game and Fish Department	Natural Resources Conservation Service	
Bureau of Indian Affairs	Nevada Department of Wildlife	
Bureau of Land Management	New Mexico Office of the State Engineer	
Bureau of Reclamation	Rio Grande Joint Venture	
California Association of Four Wheel Drive Club	Rocky Mountain Bird Observatory	
California Department of Fish and Game	Sky Island Alliance	
Cocopah Indian Tribe	Sonoran Joint Venture	
Colorado River Indian Tribes	Texas Parks and Wildlife Department	
Fort McDowell Nation	U.S. Department of Defense	
Gila River Indian Tribe	U.S. Fish and Wildlife Service	
Instituto Nacional de Ecología	U.S. Forest Service	
National Park Service	U.S. Geological Survey	
Native American Land Conservancy		

In 2013, the Southern Rockies Landscape Conservation Cooperative will participate in an integrated and organized effort together with the Great Northern, Plains and Prairie Potholes, and Great Basin Landscape Conservation Cooperatives to support planning efforts for greater sage grouse. The focus of the collaboration is to engage all four Landscape Conservation Cooperatives overlapping sage grouse habitat to locate, consolidate, analyze and provide a unified point of access for sage-grouse data to all those engaged in planning a successful sage-grouse conservation strategy. The specific outcomes of this threeyear effort will include: 1) a clearinghouse for sage-grouse population and sagebrush ecosystem data; 2) an applied analysis of future habitat condition and population vectors useful to guide conservation planning; and 3) decision support tools to assist management agency partners to make science-informed decisions about allocating resources for grouse conservation. Funding for this effort is being provided by the Fish and Wildlife Service, using Adaptive Science funding provided by the Fish and Wildlife Service Office of Science Advisor.

The Southern Rockies Landscape Conservation Cooperative is also working with the Bureau of Land Management (BLM) to coordinate efforts related



In 2013, the Southern
Rockies Landscape
Conservation Cooperative
will participate in an
integrated and organized
effort together with the
Great Northern, Plains
and Prairie Potholes, and
Great Basin Landscape
Conservation Cooperatives
to support planning efforts
for greater sage-grouse.

to BLM's Ecoregional Assessments and the Southern Rockies Landscape Conservation Cooperative's comprehensive science assessment. The BLM has requested the Southern Rockies Landscape Conservation Cooperative to host workshops to allow the Landscape Conservation Cooperative Science Working Group to review the Colorado Plateau Rapid Ecoregional Assessment report and facilitate drafting of an interagency regional report summarizing its findings, opportunities and challenges. The Southern Rockies Landscape Conservation Cooperative intends to use these same workshops to support the development of a comprehensive science needs analysis for the Landscape Conservation Cooperative, also planned for FY 2013. Through this collaborative effort, the Southern Rockies Landscape Conservation Cooperative and the BLM can share information about their respective efforts, avoiding duplication and avoiding partner fatigue by addressing two purposes through the workshops.

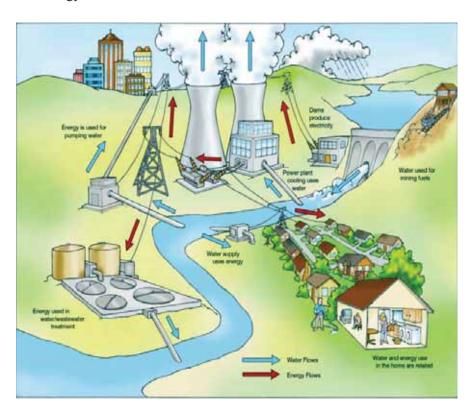
Southern Rockies Landscape Conservation Cooperative Steering Committee		
Arizona Game and Fish Department	New Mexico Office of State Engineer	
Bureau of Indian Affairs	Pueblo of Jemez	
Bureau of Land Management	Shivwits Band of Paiutes	
Bureau of Reclamation	The Nature Conservancy - Migratory Bird Program	
Colorado Department of Natural Resources	Trust for Public Lands	
Colorado Natural Heritage Program	U.S. Fish and Wildlife Service	
Intermountain West Joint Venture	U.S. Forest Service	
National Park Service	U.S. Geological Survey	
Natural Resources Conservation Service	Utah Governor's Public Lands Policy Coordination Office	
New Mexico Department of Game and Fish	Wyoming Game and Fish Department	

Reclamation recently announced the award of \$1.65 million in cost-shared WaterSMART funds for 19 new Landscape Conservation Cooperative applied science projects in 2012. The projects were selected through a competitive process. Through these partnerships with States, Tribes, water users, research institutions, and nonprofit groups, Reclamation is promoting shared learning while advancing progress on the priority science needs of the Desert and Southern Rockies Landscape Conservation Cooperatives. Working in concert with Reclamation, the Fish and Wildlife Service also funded several projects in high-priority research areas. To maximize the utility of its WaterSMART research funding, the Fish and Wildlife Service focused its financial resources on complementary investigations into areas not already funded through Reclamation's program. Funded research areas included aquatic habitat restoration for desert ecosystems and an evaluation of climate change impacts on birds of the Sonoran Desert.

Progress on the nine projects awarded in 2011 continues. The preliminary findings of those studies promise significant improvements in our understanding of ground and surface water interactions, fish habitats and species survival mechanisms, and the biodiversity of fish in waters common to the U.S. and Mexico.


## The Energy-Water Nexus

Water and energy are inextricably linked. Water is necessary to generate power, whether it is the kinetic source to turn a hydroelectric turbine; the thermal workhorse for a coal-fired power plant, cooling, and emissions control; or the water needed for mining, transportation, and decommissioning for other electricity-generating sources. Likewise, energy is a necessary component of water. Energy is required to store, move, and treat water on the supply side as well as the waste side. According to the California Energy Commission's 2005 Integrated Energy Policy Report, the State of California's annual water-related energy accounts for about 20 percent of the State's total electricity consumption, about a third of non-power plant natural gas consumption, and about 88 million gallons of diesel fuel consumption. The Oregon Water Resources Department estimates that about 21,000 pumps were used in 2008 to pump irrigation water in Oregon, resulting in electricity costs of about \$49 million that year. In this sense, water saved is energy earned, and energy saved is water earned.



The relationship between energy and water, from the United States Department of Energy's 2006 report, Energy Demands on Water Resources: Report to Congress on the Interdependency of Energy and Water.

While Reclamation's earliest vision was to help reclaim the arid west, primarily through irrigation of land to make it agriculturally productive, Interior and Reclamation have long recognized the value of developing hydroelectric power as we strive to extract the most out of each drop of water. Today, Reclamation is the Nation's second largest generator of hydroelectric power, operating 53 hydroelectric power plants with a capacity of about 15,000 megawatts of electricity per year. Reclamation generates an average of 40 billion kilowatt-hours each year—enough to power almost 3.5 million homes.



The Ponderosa Powerplant, installed by Swalley Irrigation District in Oregon with ARRA funding (top right). The powerplant, part of a project to increase the use of renewable energy and also address water efficiency, is housed in a building adjacent to an existing irrigation canal to take advantage of a drop in elevation at the site (above).



Power from Reclamation facilities is transmitted on the interconnected transmission grid and sold on the wholesale power market. Bonneville Power Administration and Western Area Power Administration, which are part of the Department of Energy, market Reclamation's power to customers. Reclamation, along with Bonneville and Western, serve customers in 17 western and central States.

In 2010, as Reclamation expanded existing programs and incorporated them into WaterSMART, several steps were taken to emphasize the link between energy and water—each in consideration of the other. Projects that implement renewable energy are now eligible for WaterSMART Grant funding. In its evaluation of funding proposals, Reclamation also prioritizes those proposals that describe the estimated energy savings from planned water efficiency improvements. These projects have included everything from installing new hydroelectric turbine generators on canals and conduits; to building storm water recharge systems—taking advantage of local water, thus minimizing the need to pump water from distant sources; to building wind power generation—replacing supplied power for pumping; to installing automated systems on facilities—avoiding driving and fuel consumption; to increasing availability of water for downstream hydroelectric facilities.

## **Progress to Date**

Since 2010, Reclamation has awarded six WaterSMART Grants for projects that incorporate renewable energy improvements into existing water delivery facilities. Together, those projects are expected to result in over 3500 kilowatts of new renewable energy capacity.

Through an FY 2011 WaterSMART Grant, the **Boise Project Board of Control**, near Homedale, Idaho, west of Boise, is developing an 839 kilowatt power plant at the "Fargo Drop," a change in elevation in the existing irrigation canal system. The project will generate

hydroelectric power that will be sold to the Idaho Power Company, and revenues are expected to offset as much as 30 to 40 percent of the operational costs of the irrigation system. The project will also include installation of a Supervisory Control and Data Acquisition system to improve regulation flows in the Deer Flat Low Line Canal below the Fargo Drop diversion. The new power plant is expected to be operational in the spring of 2013.

This year, another project in Idaho that incorporates renewable energy improvements into the delivery system has been selected for WaterSMART Funding. The Consolidated Irrigation Company in the Bear River basin in southern Idaho will convert an unlined earthen canal to high-pressure pipe and install advanced measuring devices, improvements expected to result in water savings of over 9,400 acre-feet each year once the project has been completed. To take advantage of an elevation change as the new pipeline drops into Glendale Reservoir, the project also includes the installation of a 500-kilowatt hydropower facility to generate renewable energy. The project is expected to begin construction in 2013.

Sponsors of WaterSMART Grant projects continue to explain how their proposed water efficiency improvements can be expected to lead to energy savings as well. Since 2010, Reclamation has provided funding for more than 60 water efficiency projects whose sponsors provided energy savings estimates. Those projects together are expected by their sponsors to save over 40 million kilowatt-hours annually, the amount of energy necessary for about 3,400 households. Sponsors have used a number of different methods and assumptions to estimate energy savings:

The City of Torrance, California, has been selected to receive a WaterSMART Grant in 2012. The City will make improvements so that storm water can be filtered and used to recharge groundwater rather than flowing untreated to the ocean. The City estimates that by using this local source of water over the twenty-year life of the improvement, about 1,500,000 kilowatt-hours of energy necessary to deliver an equivalent amount of water from outside the region could be avoided. To make that estimate, the City drew on existing estimates that 3,000 kilowatt-hours of energy are required to move each acre-foot of water through the State Water Project to southern California.

The **Southern Nevada Water Authority**, a 2011 WaterSMART Grant recipient, took a slightly different approach to formulate an energy savings estimate. The project is expected to generate 790 acre-feet of water savings per year through rebates to residential property owners for replacement of turf grass with water efficient landscaping. To estimate energy savings that could result from the project, the Authority considered the energy necessary to treat and deliver water to the average customer: each acre-foot of water saved is expected to yield an estimated 2,118 kilowatt-hours in energy savings. The Authority expects to save about 1,600,000 kilowatt-hours annually using that approach.

"The WaterSMART Grant has made the difference in making this a more viable project for us."

-Ken Grover Boise Project Board of Control

Some applicants have quantified energy savings that will result from a reduction in pumping associated with water savings. The **South Board** of Control in Owyhee, Idaho, a 2011 WaterSMART Grant recipient, is converting open lateral canals to closed-pipe systems that will supply gravity-flow irrigation water to farm units, conserving an estimated 3,300 acre-feet of water annually. Currently, nine pumps supply water to three canals to meet supplemental needs, consuming 18 to 20 million kilowatt-hours of energy annually. The Board of Control worked with the Bonneville Power Administration to calculate that avoided pumping of 3,300 acre-feet of water each year will result in savings of 573,911 kilowatthours of energy annually.

Other applicants have quantified reductions in vehicle miles driven and reductions in carbon emissions expected to result from water efficiency improvements. Through a WaterSMART Grant, the **Shasta Community Services District** near Redding, California, is implementing a project to allow remote monitoring and control of its water distribution system. The District estimates that it will avoid about 2,080 vehicle miles annually, or about 149 gallons of fuel, by reducing the number of on-site visits by staff. Additionally, some project sponsors have incorporated more energy-efficient equipment into their water delivery systems. The Whitestone Reclamation District in Washington, a 2011 WaterSMART Grant recipient, is installing a new high-efficiency booster pump at its pumping plant. Based on the average number of hours that the pump runs and the current pumping plant efficiency, installation of the highefficiency pump is expected to save 12,343 kilowatt-hours of energy per year.

In 2010, Reclamation also restructured its WaterSMART System Optimization Review funding criteria to prioritize proposals that assess ways to increase the use of renewable energy and improve energy efficiency. As part of a System Optimization Review, the **Southwest** Kansas Groundwater Management District No. 3, in Garden City, Kansas, is examining ways to increase both water and energy efficiency in its use of Arkansas River water supplies, including the potential for installing low-head hydroelectric facilities, wind powered headgates and solar powered headgates.

Similarly, as part of new funding criteria incorporated into the Title XVI program in 2010, Reclamation prioritizes proposals based on the extent to which each project incorporates renewable energy or addresses the energy required for treatment and delivery of recycled water.

Secretarial Order 3297, which guides the WaterSMART Program, is broad in its charge to integrate water and energy policies to support sustainable use of all natural resources. In addition to the water and energy components of WaterSMART specified above, Reclamation leverages its sustainable water and power influence through other programs. In March 2010, the Departments of the Interior, Energy, and Army entered into a memorandum of understanding to help meet the Nation's hydropower needs and to align ongoing and future renewable energy efforts.

In April 2012 these agencies reported on progress, including the following accomplishments:

- Reclamation has identified 373 existing canals and conduits and 191 existing dam and reservoir sites with the total combined potential of generating an additional 1.565 million megawatt-hours annually. Additional details are available at: www.usbr.gov/power/CanalReport/ and www.usbr.gov/power/ AssessmentReport/USBRHydroAssessmentFinalReportMarch2011.pdf
- To assist hydroelectric developers in responding to these resources, Reclamation is drafting Reclamation Manual Directives and Standards for Lease of Power Privilege Processes, Responsibilities, Timelines, and Charges, which will guide applicants through a streamlined process for installation of power generation on existing facilities.
- Reclamation is actively involved in the Basin Scale Opportunity Assessment to develop an approach to hydropower and environmental assessment, emphasizing sustainable energy systems and environmental protection and restoration. http://basin.pnnl.gov
- Overall, since 2009, Reclamation has worked with its partners to install 77.5 megawatts of new hydropower generating capacity through power plant upgrades. In addition, 35.9 megawatts of capacity have been developed through the Lease of Power Privilege and Federal Energy Regulatory Commission licensing processes, with significant amounts of additional capacity under active consideration.

Reclamation is installing hydropower optimization systems for plant operators to identify and gain efficiencies. At most Reclamation facilities, a fixed water release dictates the available power capacity at any given point in time. By optimizing the plant to maximize the power capacity based on plant conditions such as efficiency curves, rough zones, outages, ancillary service demand, and the scheduled water release, the energy per acre foot of water will also be maximized. This is tantamount to increasing plant efficiency through conventional methods, such as generator rewinds and turbine uprates. It can also offset the need to build new renewable power facilities such as new hydropower plants, wind farms, or solar arrays, all of which have significant environmental and budget impacts. Optimization adds extra generation capacity to the power system without expending any fuel or water. Reclamation estimates that this system can give operators the real-time information to improve operations by one percent across Reclamation, producing 16.2 megawatts of additional power at all times.

Through WaterSMART, Interior is taking active steps to assist its partners as they consider the relationship between energy and water in planning and implementing their projects and operations. Reclamation is taking advantage of the energy capacity available on existing facilities and updating facilities to be more efficient. These and other steps are key as we work together toward sustainable management of water and energy resources.

## National Water Availability and Use Assessment

A key part of achieving Interior's sustainability goals is to inform the public and decision makers about the status and changes over time of the Nation's freshwater resources. To achieve these goals, the WaterSMART program has developed plans and begun implementation of a National Water Census by the USGS. The Census will provide a more accurate picture of the quantity and quality of the Nation's water resources for beneficial uses and the basis for an improved ability to forecast the availability of water for future economic, energy production, and environmental uses. The concept of a Census is consistent with the SECURE Water Act, which calls for the establishment of a "national water availability and use assessment program" within the USGS.

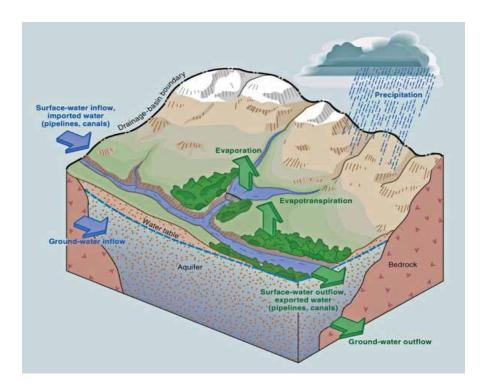
A national assessment of water availability and use is a complicated undertaking. At the time of the previous national assessments more than 30 years ago, water availability was viewed in comparatively simple terms. These early assessments focused largely on basic statistics about the quantities of water available for various human uses. Since then, competition for water resources has increased considerably and greater importance is attached to water for environmental and ecosystem needs. Likewise, concerns have grown about groundwater depletion, streamflow alteration, climate change and variability, and water-quality impairment. There is also much greater awareness of the connectivity of surface water and groundwater and the linkages between water availability and use of other natural resources.

The Census synthesizes information at the regional and national scales, with an emphasis on compiling this information in a way that is useful to States and others responsible for water management and natural resource issues. Considerable emphasis is placed on Web-based methods for delivery of information. The USGS continues to work with other organizations, Federal and non-Federal agencies, and universities to ensure that the information produced can be aggregated with other types of water-availability and socioeconomic information. To maximize the utility of the information, the USGS coordinates the design and development of the effort through the Federal Advisory Committee on Water Information.

A major undertaking of the Census is to provide estimates of selected water-budget components at consistent spatial and temporal scales across the country. Water budgets account for the inputs, outputs, and changes in the amount of water in components of the water cycle. They are the hydrologic equivalent of the deposits, withdrawals, and change in balance in a checking account and comprise the hydrologic foundation for analysis of water availability. Basic components of water budgets are precipitation, evapotranspiration, surface-water and groundwater flow into and out of the watershed, change in surface-water and groundwater storage, change in snow and ice storage, and human withdrawals and interbasin transfers.

"National water availability and use has not been comprehensively assessed in more than 30 years."

—U.S. General Accounting Office (2003)



Components of a simple water budget for part of a watershed.

#### **Progress toward Goals**

The SECURE Water Act authorized \$20 million for each of fiscal years 2009 through 2023 for the National Water Availability and Use Assessment Program. The first appropriation for this effort was \$4 million in FY 2011, followed by an appropriation of \$6 million in FY 2012. With this funding, the USGS engaged stakeholders in a discussion of priorities. In 2011, the USGS began Geographic Focus Area Studies of water availability and use in the Colorado, Delaware, and Apalachicola-Chattahoochee-Flint River Basins. In addition, five topical areas were identified to enhance future capability for a full Census.

These were (1) estimates of streamflow at ungaged locations and characterization of long-term trends in streamflow; (2) regional groundwater availability studies of principal aquifers; (3) use of remote sensing to quantify evapotranspiration; (4) improved information on human water withdrawals and return flows; and (5) developing tools and web-available resources to understand the effects of streamflow alteration on aquatic ecosystems. We report on progress to date on each of these activities below.

## **Geographic Focus Area Studies**

Throughout the United States there are areas where competition for water resources has reached a level of national attention and concern. The competing interests may arise from multiple human needs (demands for potable water, irrigation, energy, industrial processes, etc.), from competition between human and aquatic ecosystem needs, or both. The Census includes a series of studies, focused on selected large watersheds, where there is a desire on the part of watershed stakeholders to conduct a comprehensive technical assessment of water availability with the best available tools. These Geographic Focus Area Studies contribute toward ongoing assessments of water availability in these watersheds and also provide opportunities to test and improve approaches to water availability assessment

#### Apalachicola-Chattahoochee-Flint River Basin

Conflict over water resources in the Apalachicola-Chattahoochee-Flint River Basin among Alabama, Florida, and Georgia has resulted from increases in water use for municipal and industrial supplies, power generation, and agriculture. Competition over water is not limited to the State borders; during drought conditions competition among all water users can become pronounced. The Apalachicola-Chattahoochee-Flint Geographic Focus Area Study will provide information for water managers including enhanced water-use information and linked surface-water and groundwater models. This information also provides input to ecological models that predict changes in fish and mussel populations, including endangered and threatened species, in streams that flow into the mainstem rivers. Together, the databases and models can be used to make better decisions regarding how future growth and water use will affect water availability for diverse uses.

#### Colorado River Basin

The Colorado River is a critical source of water supply for much of the southwestern United States. The river supplies water to more than 25 million people, irrigates more than 3 million acres of cropland across seven "Basin States," and supports aquatic and riparian ecosystems. While surface water in the Colorado River Basin is carefully regulated and monitored, other components of the water budget are less well understood. Through stakeholder consultation, the USGS has identified the following major components of the basin water budget for investigation: (1) estimation of current water use – in particular the consumptive use of water – and historical trends in water use into the future, (2) regional and field scale assessments of evapotranspiration and the dynamic variation in snowpack water content, and (3) estimation of groundwater discharge to streams and rivers. Better quantification of these components of the basin water budget will provide water managers with the increased knowledge of water sources and water movement and enhance their ability to make resource management decisions. For example, preliminary studies by the USGS indicate that somewhere between 20 and 60 percent of the surfacewater flow in the upper basin is derived from groundwater discharge. Identification of stream reaches that receive large amounts of groundwater discharge will be a major effort in the upper portion of the Colorado River Basin during the Geographic Focus Area Study.

**Delaware River Basin** 

The Delaware River Basin covers parts of four States (New York, New Jersey, Pennsylvania, and Delaware). The basin has the largest inter-basin withdrawal of water east of the Mississippi River and provides water to over 15 million people. The information, databases, and products developed as a part of the Delaware River Basin Geographic Focus Area Study will contribute significantly to the information needs of the Delaware River Basin Commission "Strategy for a sustainable future water supply." Products will include (1) a database of water withdrawal, use, and return flow information for watersheds that will be accessible to waterresource managers in the basin; (2) a web-based tool developed using index streamgages to estimate daily streamflow from 1960 to 2010 for ungaged streams in the basin; (3) an evaluation of water needs for aquatic ecological systems within the basin including an updated decision support system for sections of the river, and development of flow and aquatic assemblage response relations for tributaries; and (4) a hydrologic model of the non-tidal portions of the watershed tributaries that can be used

Preliminary USGS studies estimate that 20 to 60 percent of surface-flow in the upper Colorado River basin is derived from groundwater discharge.

"The Census is a great example of leveraging resources for both the benefit of regional water management and the National Water Use and Availability Initiative. The Delaware River Basin Commission is getting invaluable assistance in the form of customized work products that advance our long-term Strategy for Sustainable Water Resources, and the USGS is getting very specific integrated water resource management feedback from a data rich basin that will inform and ground truth the National Water Census to ensure that it is a value added to water managers across the Nation."

—Robert Tudor,
Deputy Executive Director
Delaware River Basin
Commission

by water resource managers through an easy to use interface to evaluate potential impacts from future population, land-use, or water-demand scenarios.

#### **Surface Water**

The USGS operates over 7,000 streamgages to provide information on floods, droughts, and current water availability across the United States. This network of streamgages provides real time information and historical context for water resources planning and assessment. For studies of trends in streamflow and water availability, long historical records are critical. While extensive, the streamgage network cannot provide direct observations of streamflow at every location of interest. The Census aims to improve upon the information that is currently available at ungaged locations by providing estimates of daily streamflow at watersheds nationally through a point and click web application. A second major goal of the surface-water component of the Census is to evaluate trends in streamflow over time from a wide variety of causes, including changes to water-management strategies, land-use changes, and climate variability or change.

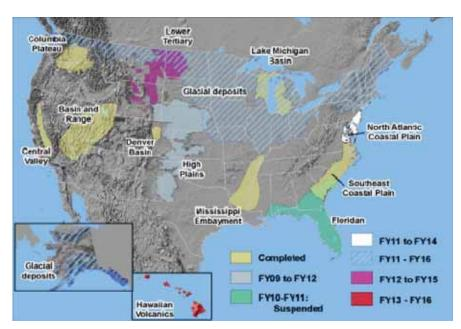
#### **Groundwater**

Groundwater presents a particular challenge in providing a complete budget on a watershed basis. Aquifer systems are complex, three-dimensional geologic features. They can cover great distances, commonly do not conform to surface-water divides, and may obtain most of their recharge at locations far from where the water discharges to a well or surface-water body. Because of these and other complexities, groundwater systems are incorporated into the Census in two ways. A major element of the Census focuses on regional analyses of groundwater availability in principal aquifers that collectively account for more than 90 percent of the Nation's total groundwater withdrawals. These studies are underway as part of the USGS Groundwater Resources Program. In addition, to the extent possible, estimates of groundwater recharge, storage, and discharge at the watershed scale will be made using a combination of information from the large-scale studies, data from observation well networks, analysis of streamflow records, and other available information.

## **Evapotranspiration**

Evapotranspiration is an essential component of water budget determinations for water availability. It is also a fundamental variable of water use, especially for irrigation, with great importance for administration of water rights and river basin compacts. Historically, reliable quantification has required observations at sites having specialized instruments. However, these sites represent only local conditions, making evapotranspiration difficult to quantify over broad areas such as irrigation districts, river basins, or States. The USGS is applying its satellite remote sensing resources and expertise to quantify evapotranspiration across the landscape. The Geographic Focus Area Studies provide the context for testing evapotranspiration remote sensing methods for eventual application across the country to address both broad water availability and specific irrigation water use purposes.

There is an established evapotranspiration remote sensing community in the West with a history of estimating crop water use with Landsat imagery. Universities, consultants, State agencies, and Reclamation have



A map of USGS Groundwater Resources Program regional groundwater study areas, including the fiscal years during which the studies are planned to occur.

all contributed to the development and application of techniques of this kind. To avoid duplication of effort and maximize contributions by various agencies to the Water Census, the USGS has entered into a partnership with Utah State University to develop specifications and guidelines for estimating crop evapotranspiration in the West with remote sensing. The vision is for a prescribed framework for inputs, techniques, and proven model performance, within which various entities could employ the model of their choosing, and publish crop water-use figures that would be recognized and accepted by the broad community of Western water stakeholders. In this way, important economies could be realized, while at the same time meeting standards for accuracy and precision for the Census.

The Central Valley of California is another area where evapotranspiration remote sensing methods are being tested, leveraging ongoing USGS research on water productivity, and addressing the need for better quantification of fallowed land extent. In the first case, both yields and water use are being mapped, field by field, to reveal variations in the amount of "crop per drop," a valuable refinement to water-use reporting. In the second case, the objective is to better characterize the impacts of water shortages on land and water use by irrigated agriculture, a significant information gap identified by the California Department of Water Resources and other stakeholders participating in the National Integrated Drought Information System California Pilot, a NOAA-led activity.

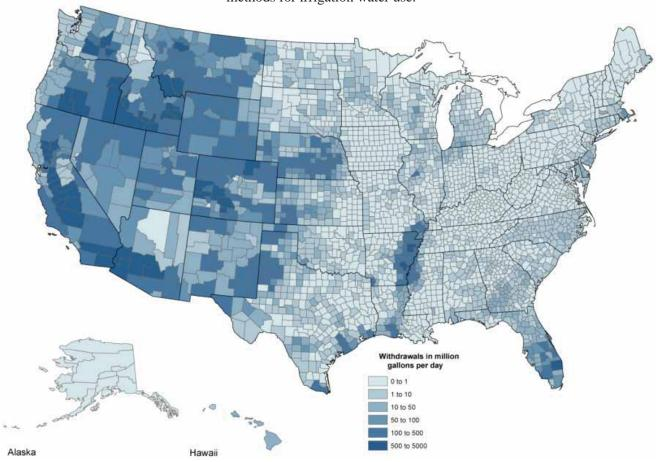
#### **Water Use**

Information on human water withdrawals and return flows is critical information for the demand part of the water budget. Better information about components of water use such as withdrawal, conveyance, consumptive use, and return flow by sector of use and the factors which influence these components will allow water managers and users to make better decisions for the future.

Every five years since 1950, the USGS has produced a report on *Estimated Use of Water in the United States*. The most comprehensive of these reports was for 1995 and provided estimates of withdrawals, public-supply deliveries, wastewater returns, and consumptive use for 11 sectors of water use. The scope of subsequent reports did not include some sectors, and

estimates of consumptive use. In addition, reports subsequent to 1995 estimated water use for counties but not watersheds, as previously done. The omitted components reduce the usefulness of this periodic assessment of the Nation's water use. As part of the Census, the USGS plans to return to the full assessment as represented by the 1995 report.

Efforts also are underway to improve estimation methods for the two largest sectors of the Nation's water use: thermoelectric power and irrigation. Thermoelectric power represented 49 percent of U.S. withdrawals in 2005, although significant amounts of the water withdrawn is returned to a surface-water body and is readily available for other uses. The USGS is developing improved estimation techniques for powerplants utilizing data reported to the U.S. Energy Information Administration. The two agencies are working together to improve the quality and usefulness of the reported data. Water withdrawals for irrigation made up 31 percent of 2005 withdrawals. Compared to thermoelectric power, a larger proportion of the water withdrawn for irrigation is consumed through evapotranspiration or incorporated into the crop, leaving less available for immediate reuse. The USGS has initiated several studies to analyze and improve estimation methods for irrigation water use.



Freshwater irrigation withdrawals by county, 2005.

A major goal is to refine the scale of water-use information. Efforts are underway to develop a National site-specific water-use database as part of the USGS National Water Information System, which will contain withdrawal, conveyance, use, and discharge information. Withdrawal locations, conveyances, and water system information is being entered for the public supply sector initially. Thermoelectric power plant locations and withdrawals will be added to the database, followed by other sectors for which site-specific information can be developed. Detailed, long-term information on withdrawals, conveyances, consumptive use, and

return flows will provide the critical demand component for studies of the interactions between human water use and the natural hydrologic system.

#### **Ecological Water Science**

Ecological water science has advanced greatly over the past two decades driven largely by a need to better understand the relation between ecological water uses and the environmental flows required to maintain those uses, prevent degradation of freshwater ecosystems, and better maintain a balance between human and ecological water needs. The Census has a distinct role to fulfill in ecological water science and this includes developing novel tools and web-available resources that provide stakeholders and ecological water science practitioners with the hydrologic and biological information necessary for comparing natural and altered hydrologic regimes and understanding the effects of streamflow alteration on aquatic ecosystems. This approach is being applied at two distinct scales—nationally and at the large river basin scale as part of the Geographic Focus Area Studies.

In support of ecological water science at the national scale, the Census is developing and comparing flow modeling tools for building a national hydrologic foundation of baseline hydrographs that will ultimately provide hydrologic statistics for all ungaged streams in the United States. This information will be served directly to stakeholders via a map-based National Data Portal. This data portal will enable connections to other large data compilations including those collected by other Federal, State and Tribal organizations.

In addition to the national scale efforts, ecological water science is part of each of the Geographic Focus Area Studies at the large river basin scale. Ecological water science activities in the Apalachicola-Chattahoochee-Flint combine basin-wide streamflow models with onthe-ground measurements of changes in the occurrence or abundance of different kinds of fish and mussel species. In the Colorado River Basin, the Upper Verde River is serving as the first sub-basin for ecological water analysis. The analysis includes determining the hydrologic record, how far the seasonal hydrology departs from the historic record, the amount of habitat needed to support different types of aquatic species under different flow volumes, a status of the native and nonnative species, and a water budget including groundwater that helps identify reaches vulnerable to drying. Competing water needs in the Delaware River Basin, the longest undammed river east of the Mississippi, make it ideal for developing tools for sustainable management and water conflict resolution. Field and laboratory experiments are underway to develop habitat suitability criteria that model the relation between physiological response of key species and changes in temperature and hydrology.

Research findings and modeling tools developed as part of the Geographic Focus Area Studies, as well as the national-scale effort, will be useful to State and Federal natural resource agencies and other stakeholders charged with ensuring that water management actions are consistent with meeting human needs and protecting biological integrity as mandated by the Clean Water Act and with conserving imperiled and (or) recreationally valued species. Developing modeling tools with a high degree of transferability is an important element of the Census and the research, tools, and



Fish assemblage sampling in the upper Apalachicola-Chattahoochee-Flint River Basin. Field data will inform models that can be used to simulate biological responses to changes in water availability.

applications being developed as part of the ecological water science efforts are expected to have applicability well beyond the borders of the study areas in which they were developed.

#### **Planning for the Future**

Progress toward a Census has been made by integrating information from a number of programs. Over the next few years, progress will continue with existing efforts and expand as funding allows. In addition to completing the work described above, priorities for future work (not in priority order) are as follows:

Expand Geographic Focus Areas—Geographic Focus Area Studies provide an opportunity to prototype approaches and leverage and support ongoing water availability studies. The three current Geographic Focus Area Studies will be completed in 2014. Future Geographic Focus Areas will be identified using criteria being developed as part of the implementation plan for the USGS strategic science direction on water resources.

Evaluate impaired surface water and groundwater that may be important future sources of water supply—The National Water Availability and Use Assessment includes an assessment of "impaired surface water and groundwater supplies that are known, accessible, and used to meet ongoing water demands." Likewise, the SECURE Water Act calls for a brackish groundwater assessment. Since passage of the Act, the USGS Groundwater Resources Program undertook preliminary work developing approaches to brackish water assessment in three areas.

Continue to enhance ways to bring information together from multiple sources—It is critical that the Census use information available from multiple sources to the extent possible. The Census Program will continue to work through the Federal Advisory Committee on Water Information to enhance this capability, including possibilities for data portals that provide ready access to data from multiple agencies, such as proposed by the advisory group's Subcommittee on Ground Water.

Work with State and other agencies to enhance water-use datasets—Studies summarizing water use highlight limitations and inconsistencies in water-use data collection and reporting across the United States (National Research Council, 2002; U.S. Government Accountability Office, 2009). Reported water use relies heavily on estimates by State agencies, and estimation procedures vary from State to State. The Census provides an opportunity to establish agreed upon standards for estimating, reporting, and storing water use data from various categories. In addition, USGS has accentuated efforts to work with other Federal agencies such as the Department of Agriculture and the Department of Energy, particularly with respect to water-use data related to thermoelectric power generation and irrigation water use.

Identify areas where there is the most uncertainty in various types of data—The Census must focus efforts on the most critical areas rather than spread its effort equally over the landscape. One factor to consider in focusing efforts is where the uncertainty in different types of data is greatest. The Census will use uncertainty analysis from models to help address this issue.

## Securing a Sustainable **Water Future**

WaterSMART provides the framework Interior needs to successfully join the related water resource programs of its bureaus and offices in pursuit of a single unifying purpose: to secure a sustainable water future for the nation. Solutions to complex water resource challenges now and in the future will require finding balance among the many uses of water that support people, the economy, and the environment, and between the supply of water and the demand for water. Likewise, a balanced strategy for sustainable management of water resources includes efforts to conserve existing supplies through efficiency and reduced demand, developing available sources of water, planning for an uncertain future in the face of a changing climate, and integrating water and energy policies. By building on the success of WaterSMART, Interior will continue providing leadership and assistance to partner states, tribes, regional and local governments, and conservation organizations as a responsible steward of the Nation's natural resources.

For more information, visit www.usbr.gov/watersmart.